Appendix A

Public Meeting One

Erie County

Bicycle and Pedestrian Plan Update Public Meeting

Date: 10/21/19 **Time:** 4:00 PM **Location:** Erie County Services Center 2nd Floor Conference Room

2900 Columbus Avenue Sandusky, OH 44870

Staff will be on hand to discuss draft chapters. Come voice your opinion on the recommended infrastructure projects. Materials will be available by request and posted online. If you are unable

to attend, please send your comments by 11/11/19.



https://www.eriecounty.oh.gov/ErieRegionalPlanningCommission.aspx For more information contact Nicole Grohe at the Erie County Regional Planning Commission PH: 419.627.7792 E-mail: NGrohe@ErieCounty.OH.Gov

Name:	Erie County Bicycle and Pedestrian Plan Public Comment Form 2019
Contact Information:	Options to turn in: E-mail (Ngrohe@Eriecounty.OH.Gov), mail (ERPC 2900 Columbus Ave. Sandusky, OH 44870) or in person to ERPC offices by <u>11/11/19</u>
	Meeting materials are also online at: https://www.eriecounty.oh.gov/ErieRegionalPlanningC ommission.aspx or by request
Comments:	

Erie Regional Planning Commission Bicycle and Pedestrian Plan Public Meeting Minutes October 21st, 2019

PRESENT: Steve Siesel, Citizen; Tom Horsman, Nicole DeFreitas and Wes Poole, City of Sandusky; Steve Poggiali, Carrie Whitaker and Nicole Grohe; ERPC staff.

Ms. Grohe began the meeting at 4:00 PM on the Second Floor Conference Room of the Erie County Services Complex, 2900 Columbus Avenue. She discussed that the draft completed portions of the plan were printed and available for review and discussion. She stated that she would answer and discuss any questions on this material. She added that the material has been posted online and that public comment sheets will be accepted until 11/11. She stated that she would then compiled and share the comments with the plan steering committee for consideration. She then discussed some of the suggestions she had received to date with the group and encouraged the group to share any suggestions or concerns they had. The topics that were discussed were as follows:

-The purpose of the plan and how it interconnects with the US 6 Corridor Plan, Regional Safety Plan, MPO Long Range Transportation Plan, Sandusky Bay Pathway and other local plans

-Adding an additional bicycle route on SR 113 in Milan from SR 113 to Elm Street

-Further exploring ways to connect into the North Coast Inland Trail

-Economic and tourism related benefits that could be obtained through bicyclist for the region and at a local level

-The next steps in the planning process for the plan

Pertaining to the proposed ODOT bicycle routes:

-Moving portions of the route off of US 6 near the City of Sandusky/Perkins and Huron Townships towards roads with lower traffic volumes

-What the purpose of route designation is and what occurs if it comes to fruition

-Exploring removing portions of the route onto other roads to expedite the approval process

-Reconfiguring portions of the route south of the City of Huron to follow Berlin Road instead of the proposed north to south route

-Removing a portion of the route that deviates into a residential area in Vermilion near the Lorain County line

She concluded the meeting by handing out the public route voting sheets and comment forms for participants to fill out. She encouraged those present to distribute the sheets to

others who may be interested in the planning material. She added that another public meeting will be held when the draft plan is done and that meeting date will be circulated once finalized.

Respectively Submitted,

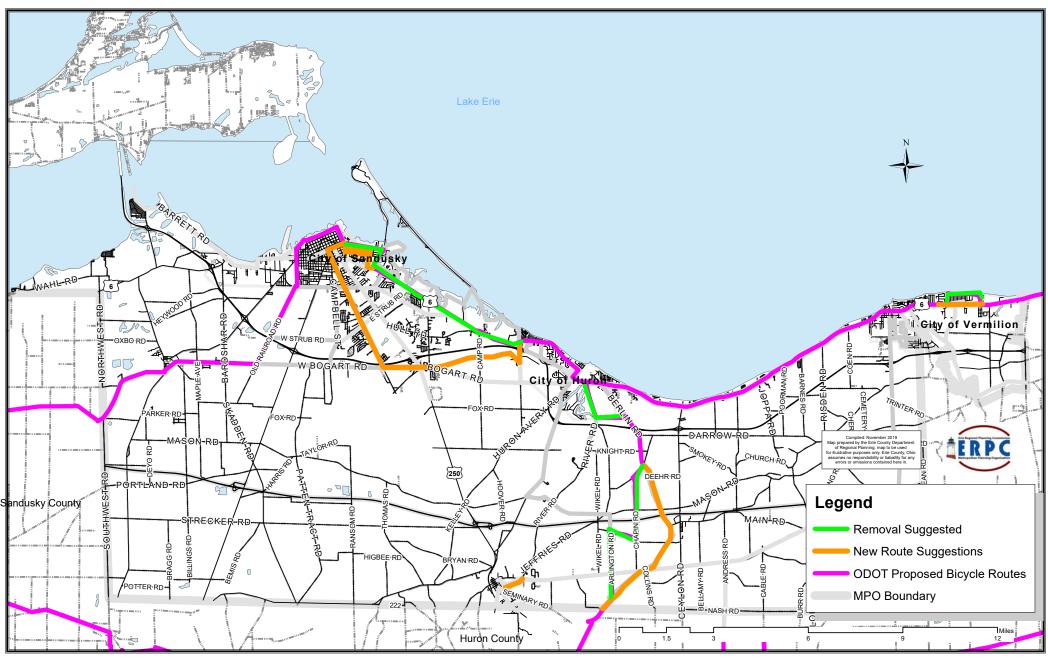
Nicole Grohe, Associate Planner Erie County Offices of Regional Planning Metropolitan Planning Organization

Name: 2. RUSPERt	Erie County Bicycle and Pedestrian Plan Public Comment Form 2019
Villageot	Options to turn in: E-mail (Ngrohe@Eriecounty.OH.Gov), mail (ERPC 2900 Columbus Ave. Sandusky, OH 44870) or in person to ERPC offices by <u>11/11/19</u>
	<u>Meeting materials are also online at:</u> https://www.eriecounty.oh.gov/ErieRegionalPlanningC ommission.aspx or by request

Comments:

to Elmst in milan -widened Shoulder and Striping
Striping
· · · · · · · · · · · · · · · · · · ·

.



Bicycle and Pedestrian Adjoining Trails and ODOT Proposed Routes with Erie County Proposed Routes

Nicole Grohe

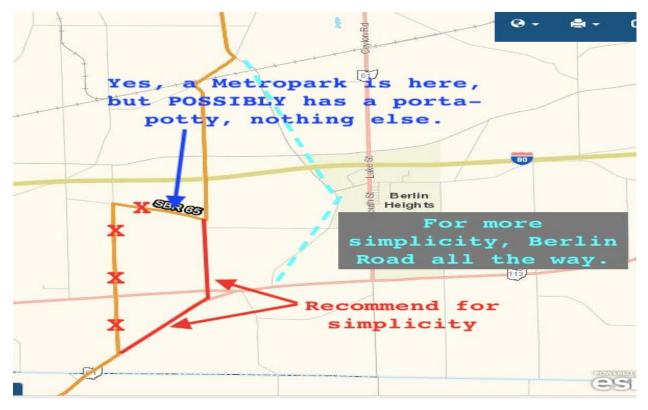
From: Sent: To:	Nicole Grohe Monday, November 18, 2019 9:45 AM 'abbey@eriecountyedc.org'; 'amoore@eriemetroparks.org'; Ann and John; Carolyn Hauenstein; Carrie Whitaker; Crystal Bunts; Dan Baum; Doug Green; 'dpollick@eriecohealthohio.org'; gboyle@perkinstownship.com; Greg Voltz; 'Jeanie Wertenbach'; jforthofer@vermilion. net (jforthofer@vermilion.net); John (jorzech@ci.sandusky.oh.us); Matt Rogers; Melissa Bayer Smith; Muratori, Dennis; NDeFreitas@ci. sandusky. oh. us (NDeFreitas@ci.sandusky.oh.us); Pat Shenigo; Paul Sigsworth; Rich (00ug00@gmail.com); ssiesel@buckeye-express.com; Stephen Shoffner
	(Shoffner@eriecounty.oh.gov); Steve Poggiali; Thomas Horsman; Veelynn Dover; 'wpoole@ci.sandusky.oh.us'
Subject:	Bicycle and Pedestrian Plan Public Comments
Attachments:	Public Suggestions Alternate Routes.pdf; Public Meeting Minutes 10.21.pdf; Public Comments Draft Plan.pdf

Good morning,

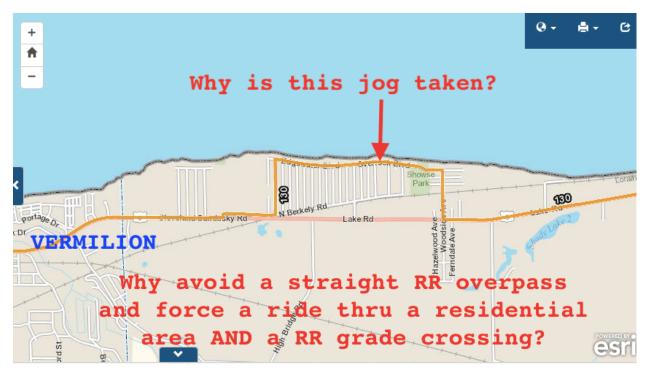
I have attached comments that were received during the public comment period (through 11/11) as well as notes for your consideration. I will send you copies of the plan prior to our meeting 1/7 at 2 PM. I have asked Mr. DeLombard to be on the steering committee-you can review his comments in the attachments. I have added his suggestions as alternates to the map, so the routes will remain the same with additional segments. I opted for this approach that way if implementation does occur both ways could be further examined. I also had a request from the Village of Milan to add Berlin Road to the map between SR 113 and Elm Street. Please see the attached map showing these alternates. There is another public meeting set to occur 12/2 for the public to review the draft plan. After that meeting, I will follow a similar approach as this one and send you any comments/suggestions and how they were handled. Please let me know if you have other thoughts or want anything changed. Thanks.

Sincerely,

Nicole Grohe, AICP Associate Planner Erie County Regional Planning Metropolitan Planning Organization 2900 Columbus Ave. Sandusky,OH 44870 419.627.7793-Phone 419.627.6670 –Fax ERPC's website Friend us on Facebook



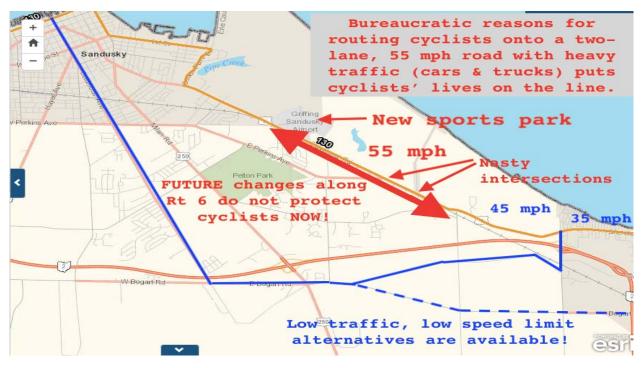
Chapin/Arlington Road



US 6 Vermilion



River Road Huron



US 6

Public Comments on the Draft Bicycle/Pedestrian Plan



Cedar Point Dr. Sandusky



US 6

Erie Regional Planning Commission Bicycle and Pedestrian Plan Public Meeting Minutes December 2nd, 2019

PRESENT: Steve Shoffner, Erie County Commissioner; Greg Voltz, City of Sandusky; Steve Poggiali and Nicole Grohe; ERPC staff.

Ms. Grohe began the meeting at 4:00 PM on the Second Floor Conference Room of the Erie County Services Complex, 2900 Columbus Avenue.

She presented an overview of the plan through a power point presentation. Maps were also set up in the room and available for review. She stated that she would answer and discuss any questions on this material.

She added that the material has been posted online and that public comment sheets will be accepted until 12/30. She stated that she would then compile and share the comments with the plan steering committee for consideration before the recommendation of the plan to the MPO Technical Advisory/Policy Committees.

Respectively Submitted,

Nicole Grohe, Associate Planner Erie County Offices of Regional Planning Metropolitan Planning Organization

Name: Contact Information:	Erie County Bicycle and Pedestrian Plan Public Comment Form II 2019 Options to turn in: E-mail (Ngrohe@Eriecounty.OH.Gov), mail (ERPC 2900 Columbus Ave. Sandusky, OH 44870) or in person to ERPC offices by <u>12/30/19</u> <u>Meeting materials are also online at:</u> <u>https://www.eriecounty.oh.gov/ErieRegionalPlanningC</u>
	ommission.aspx or by request
Comments: ERIC	E Dodn'IL - Erie Co. Soir/water
· · · · · · · · · · · · · · · · · · ·	
Add c	idewalks on Rye Beach Near US J interchange
	icewaips on nge serier
Road	near US 2 intercharge
Bey and	The Railroad tracks.
Lots	e conclinary.
	porest in the monthly a
I IN Th	e conclusion
	9
· · · · · · · · · · · · · · · · · · ·	

,

Name: Frank VAlli	Erie County Bicycle and Pedestrian Plan Public Comment Form II 2019
Contact Information:	Options to turn in: E-mail (Ngrohe@Eriecounty.OH.Gov) mail (ERPC 2900 Columbus Ave. Sandusky, OH 44870) of in person to ERPC offices by <u>12/30/19</u>
	<u>Meeting materials are also online at:</u> https://www.eriecounty.oh.gov/ErieRegionalPlann ommission.aspx or by request
Comments:	
Pedestriar	is on Pipe Street
	······································
	·

Public Meeting Two

Erie County

Bicycle and Pedestrian Plan Update Public Meeting

Date: 12/2/19 Time: 4:00 PM Location: Erie County Services Center 2900 Columbus Avenue Sandusky, OH 44870 2nd Floor Conference Room

Staff will present an overview of the plan and be on hand to answer any questions. Materials will be available by request and posted online. If you are unable to attend this meeting, please send your comments by 12/30/2019 to the ERPC offices.



https://www.eriecounty.oh.gov/ErieRegionalPlanningCommission.aspx For more information contact Nicole Grohe at the Erie County Regional Planning Commission PH: 419.627.7792 E-mail: NGrohe@ErieCounty.OH.Gov

LEGAL NOTICE NOTICE OF PUBLIC REVIEW OF THE DRAFT PLAN OF OF THE DRAFT PLAN OF THE ERIE COUNTY REGIONAL PLANNING COMMISSION 2020 BICYCLE AND PEDESTRIAN PLAN UPDATE The Erie County Regional 164 Planning Metropolitan Planning, Organization (ERPC MPO) Is holding a public meeting to collect comments on the draft Bicycle and Pedestrian Plan

Update, The document updates the 2014 Bicycle and Pedestrian Plan and examines current conditions and future recommendations on blcycle and pedestrian activities and Infrastructure, Information in the plan will also be utilized in the 2045 Long Range Transportation Plan. A brief presentation will be held at 2900 Columbus Avenue, second floor conference room, on December 2 at 4:00 p.m. Staff will be available during this time period to answer any questions and accept comments. The plan will also be available for viewing on the ERPC MPO website at: https://www.eriecounty.oh. gov/ErleRegionalPlanning Commission.aspx or at the Erie County Regional Planning Department, 2900 Columbus Avenue, Sandusky, from 8:00 a.m. - 4:30 p.m. starting on December 2, 2019. Any comments regarding the updated plan can also be emailed (Planning@ErleCounty.OH.Gov), faxed (419.627.6670), or malled to the Regional Planning Department through December 30, 2019.

November 11, 2019

Bicycle and Pedestrian Plan Update Draft Public Meeting



December 2nd, 2019

Purpose



- Why is there a Bicycle and Pedestrian Plan?
- By having a plan in place local entities are eligible to apply for various funding opportunities that they otherwise could not
- Additionally, information in the plan is used in the Long Range Transportation Plan Update which is a mandated plan that the MPO (Metropolitan Planning Organization) must maintain
- The LRTP is a twenty year plan that forecasts transportation projects in the future for the planning area (all of Erie County and the City of Vermilion) and it is updated every five years

Purpose



- Additionally, the plan provides a regional overview of the planning area's bicycle and pedestrian network which assists locals to see beyond their jurisdictional boundaries
- This is important to the community as they (local jurisdictions) can make educated choices regarding pro-bicycle and walking efforts and work jointly if they so chose

History



- The Erie County Regional Planning Commission (ERPC) completed the first Bicycle and Pedestrian Plan in 1999
- An update was completed in 2014. This plan is the update to the 2014 plan
- Once formalized it will serve as the Bicycle and Pedestrian Plan in the planning area from 2020 through 2025



Steering Committee and Update Process



- The planning process began in December of 2018 with the creation of a plan steering committee to assist planning staff
- The committee worked with the ERPC MPO planning staff throughout the entire process reviewing sections of the plans as they were completed and providing input
- The Bicycle and Pedestrian Advisory Committee (BPAC) which was already established agreed to serve as the foundation of the plan's steering committee
- Others were invited to join throughout the process through public postings and announcements

Steering Comm	ittee Members				
Tom Horsman-City of Sandusky Planner	Nicole DeFreitas-City of Sandusky Tra	ansit Administrator	Dan Baum-Citizen		
Greg Voltz-City of Sandusky Planner	Devin Pollick-Erie County Health Depart	ment Safe	Ann Daniel-Citizen		
Wes Poole-City of Sandusky Commissioner	Communities Coordinator		John Daniel-Citizen		
Amy Palsa-Erie County Wellness Coordinator	Dawn Weinhardt Lake Erie Shores an	d Islands-Program Manager	Paul Sigsworth-Erie County Sherriff		
			Jim Forthofer- City of Vermilion Mayor		
Matt Rogers- Erie County Engineer	Jennifer Atwell-Citizen Advisory Commi	ttee Erie,	Steve Siesel, Firelands Rails to Trails Volunteer		
John Orzech- City of Sandusky Police Chief	Huron, & Richland Counties Public Out	reach Coordinator			
			Steve Schoffner-Erie County Commissioner		
Crystal Bunts-Alliance Abroad	Megan Sherlund/Melanie Murray-Perkins	Township	Brian Rospert-Village of Milan Administrator		
Group Local Coordinator	Zoning Inspector				
Amy Bowman-Moore-Erie Métro			as open to anyone who had an interest in		
Parks Director	Nicole Grohe-Erie County Regional	the plan			
Rich Delombard, Wheelman Bicycle Group Captain	Planning Commission Planner	meeting sched	ommittee has met five times with a final uled to occur after the public comment		
	Steve Poggiali- Erie County Regional	period has end	ed		
Doug Green-City of Huron Engineer	Planning Commission Director				

Plan set-up

The plan was split into the following chapters:

- Table of Contents
- Chapter One: Introduction
- Chapter Two: Goals
- Chapter Three: Existing Programs
- Chapter Four: Recommended Programs
- Chapter Five: Existing Infrastructure
- Chapter Six: To Be Constructed
 Infrastructure

- Chapter Seven: Recommended Infrastructure
- Chapter Eight: Implementation
- Chapter Nine: Public Outreach
- Chapter Ten: Conclusion
- Definitions
- Appendices A-C



Introduction Overview

• The chapter begins by explaining: why the plan is being done, the history of the plan and what resources were used to write it

• It also includes an executive summary that covers each chapter



Plans reviewed during the planning process included:

Erie County:

2040 Erie County Long Range Transportation Plan, completed 2015

Erie County Bicycle and Pedestrian Plan Update, completed 2014

Erie County State Route 4 Planning Study, completed 2015 and Safety Study, completed 2017

Erie County State Route 6 Corridor Study Draft, 2019

Ohio Department of Transportation: Bicycle and Pedestrian Program, 2018



Regional:

Lakefront Connectivity Transportation for Livable Communities Initiates Trail, 2017

City of Huron:

Safe Routes to School Travel Plan Huron, completed 2013

City of Sandusky: Safe Routes to School Travel Plan Sandusky, completed 2013

City of Sandusky Bay Pathway Plan, completed 2018

Perkins Township: Safe Routes to School Travel Plan Perkins Township, completed 2011

Vermilion: Safe Routes to School Travel Plan Vermilion, completed 2013

Village of Milan:

Safe Routes to School Travel Plan Edison Schools, completed 2017

Goals

• Goals listed in the plan were set up using the following format:

 The purpose of this format is to comply with the performance measure requirements as prescribed by Federal legislation for transportation planning

 Goals from the 2014 plan were reviewed and a performance measure were evaluated



	Objective(s)
	Performance
	Measure(s)
2	

Goal Format Example

nce s)

Consists of the overall goal. Consists of how the objective(s) can be met in

achieve the goal.

the form of a measurable action(s). Consists of what action(s) will be taken to

Strategy(ies)

Consists of who will perform the action and by Implementation when.

Goal umber	Description	Number of Performance Measures	Completed Measures	% Achieved
1	Plan Updates	1	1	100%
2	Continue and Expand Communication	2	2	100%
3	Support/Promote Bicycle and Pedestrian Safety	4	4	100%
4	Promote Tourism/Economic Development	1	1	100%
5	Increase Multi-modal Transportation Network Opportunities	2	1	50%
6	Encourage Pro-Active Planning and Design	2	2	100%
	Plan Implementation	1	1	100%
Total		13	12	92%

2020 Goal Formation

- The same 2014 plan goals were kept for the 2020 plan as the steering committee believed that format worked well
- The committee discussed updating the strategies and implementation steps as needed
- In total, 7 goals were created with twenty performance measures
- 24 strategies were created and 29 implementation steps were formed

2020 Goals

• Goal 1: Plan Updates: Covers when the plan will be updated again and by who

• <u>Goal 2</u>: Continue and Expand Communication: Discusses how the plan's information will be distributed as well as how staff will continue supporting pro- walking and bicycling efforts

• <u>Goal 3</u>: Support/Promote Bicycle and Pedestrian Safety: Covers how bicycle and pedestrian safety will be addressed and promoted



- <u>Goal 4</u>: Promote Tourism/Economic Development: Covers how tourism and economic development will be promoted and encouraged
- <u>Goal 5</u>: Increase Multi-Modal Transportation Network Opportunities : Describes how bicycle and pedestrian planning will be incorporated in future planning efforts and outreach methods
- <u>Goal 6</u>: Encourage Pro-Active Planning Design: Discusses how planning staff will encourage proactive design standards through MPO activities and projects
- <u>Goal 7</u>: Plan Implementation: Discusses how these goals will be fulfilled and by who

Existing Programs

- In this chapter local programs that involved bicycle and pedestrian components were discussed
- Activities that are ran through the MPO were covered including the Bicycle and Pedestrian Advisory Committee, educational trainings and the ERPC website etc.
- The chapter also discusses other local programs such as the state's Safe Routes to School program, safety town and metro park activities

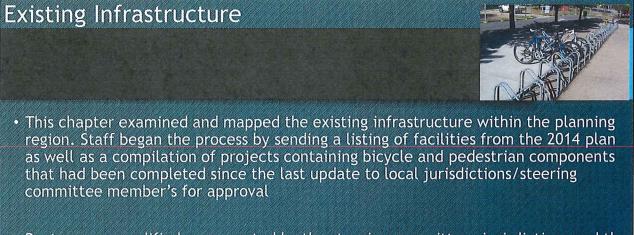


7

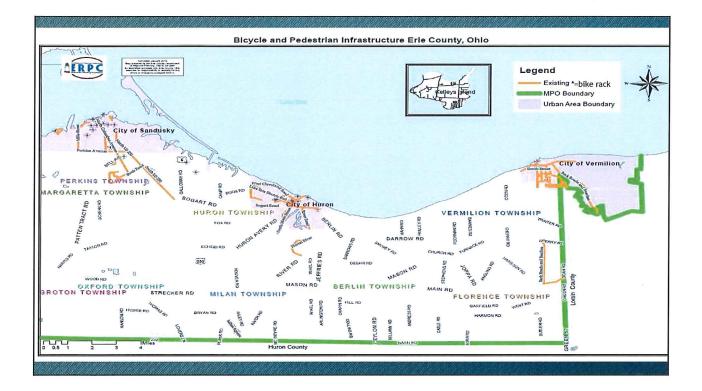
Recommended Programs

- In this chapter staff utilized feedback that was received during the public survey to make program suggestions
- After reviewing the survey responses staff grouped comments into like categories which included: education, enforcement, tourism/ nearby trail connection potential and engineering practices
- Staff then recommended programs and actions that could help alleviate some of the most frequent concerns brought up and provided examples on how it could be carried out





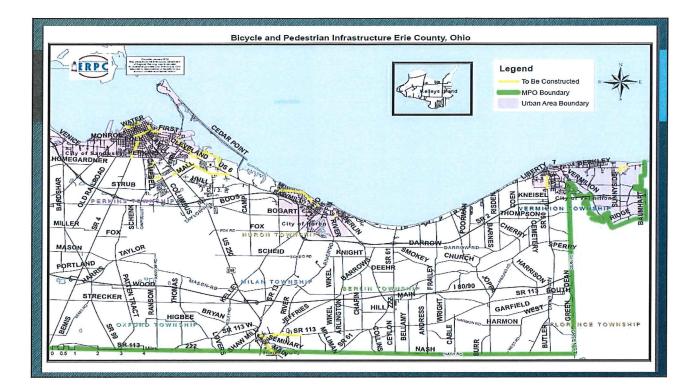
- Routes were modified as requested by the steering committee, jurisdictions and the public. In total 29 facilities were identified spanning 44 miles
- The majority of routes were located in the urban and surround areas

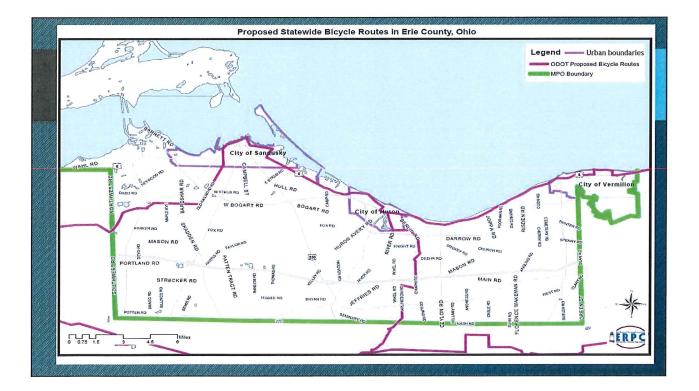


To be Constructed Infrastructure

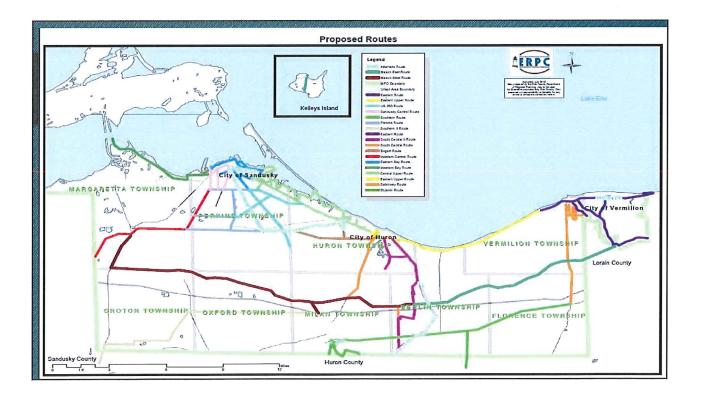
- This chapter consists of projects that were scheduled to be constructed
- For this chapter, staff reviewed plans that listed projects that were underway or had dedicated funds set aside for implementation. 16 projects were identified spanning 15 miles
- The proposed ODOT bicycle routes (spanning approximately 50 miles) were excluded from the total distance estimates since they are not yet designated
- More on the ODOT proposed state routes can be found at:
- http://www.dot.state.oh.us/Divisions/Planning/ProgramManagement/HighwaySafet y/ActiveTransportation/Pages/State%20and%20US%20Bike%20Route%20System.aspx

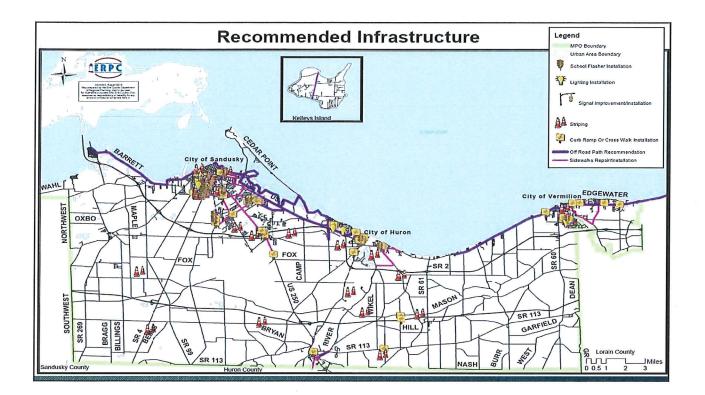
UNDER CONSTRUCTION





Recommended Infrastructure Method Staff made a list of general infrastructure recommendations and then broke them into smaller sections called routes. Staff then worked with the steering committee to finalize these a leas. A scoring process was then used to recommended projects (this concept is explained in more detail further on in the presentation). In total 18 routes were identified and they spanned 190 miles Suggested infrastructure activities included a generalized grouping of activities including crosswalk/curb installation, road striping, flasher installation, intersection modification, sidewalk repair/ installation, off road pathways and signage. Alternate Route Alternate paths were also highlighted in the recommended infrastructure projects chapter. These paths were created by public recommendation and should be considered if any work would occur on these routes in the future especially in regards to safety options Alternate routes are listed within seven routes: Eastern, Southern, Bogart Road, Perkins, Eastern Bay, Central Upper and Central Upper II





Implementation Chapter

- This chapter examines the cost of the recommended infrastructure routes and provides jurisdiction's with ways to obtain funding for these projects
- Recommended infrastructure from the plan totaled approximately \$34 million according to planning cost estimates with an additional \$2 million coming from alternate routes
- Implementation timeframes were also established and were based off of monetary cost. Timeframes are required under federal legislation ensuring that a plan is fiscally constrained.

Implementation Timeline	
Total Cost	Opportunity Period
0-\$474,612	Short-term (within 10 years)
\$474,613-\$949,224	Mid-term (10-15 years)
\$949,225-\$1,898,000	Mid/Long term (15-20 years)
\$1,899,000-	long torm (20+ years)
\$3,796,000+	Long- term (20+ years)
	Timeline Total Cost 0-\$474,612 \$474,613-\$949,224 \$949,225-\$1,898,000 \$1,899,000-

Route Name	Estim	ated Planning Cost	Alte	rnative Estimate		Total	Timeline
US 250	\$	3,680,786.07	\$	8,345.94	\$	3,689,132.01	long-term
Western Bay	\$	388,135.60		NA	\$	388,135.60	short-term
Central Upper	\$	5,668,560.25		NA	\$	5,668,560.25	long- term
Sandusky Central	\$	478,864.43		NA	\$	478,864.43	mid-term
Perkins	\$	525,713.19	\$	246,680.00	\$	772,393.19	mid-term
Eastern	\$	8,305,475.00	\$	246,680.00	\$	8,552,155.00	long-term
Eastern Bay	\$	401,070.35	\$	352,400.00	\$	753,470.35	mid-term
Bogart	\$	150,480.00	\$	834,594.00	\$	985,074.00	mid-long term
Sailorway	\$	527,369.60		NA	\$	527,369.60	mid-term
Southern	\$	237,754.00	\$	249,045.74	\$	486,799.74	mid-term
Eastern Upper	\$	13,078,690.84		NA	\$ 1	3,078,690.84	long-term
Western Central	\$	1,105.00		NA	\$	1,105.00	short-term
Division	\$	200,532.14		NA	\$	200,532.14	short-term
South Central II	\$	425,061.98	\$	11,127.92	\$	436,189.90	short-term
South Central	\$	19,002.88		NA	\$	19,002.88	short-term
Southern II	\$	27,820.80		NA	\$	27,820.80	short-term
Mason West	\$	36,165.74		NA	\$	36,165.74	short-term
Mason East	\$	19,473.86		NA	\$	19,473.86	short-term
Total Estimated	\$	34,172,061.73	\$	1,948,873.60	\$ 3	6,120,935.33	NA

Validity Score Measurement

- In addition to implementation timeframes, staff also created a scale to measure how receptive the community would be to project as well as if there was a documented need for it
- The validity scale assigned points to various categories including public input, accident history, planning history and connect potential
- The chart on the next slide depicts the top projects according to their validity score and monetary costs

			ucture Reccomendations				
Route Name	Steering Committee Reccomendation-5 per instance (max. 15)	User Survey Reccomendation-1 per instance (max. 5)	Public Meeting - 1 per instance (max. 5)	Linked Specifically to Another Plan/Project-10	Documented High Accident Location-15	Total	Ra
Division	5	0	0	0	0	5/50	
Southern	5	1	1	10	0	17/50	+
Perkins	15	1	1	10	15	42/50	
Southern II	0	1	1	0	0	2/50	1
Sailorway	0	0	0	10	15	25/50	
Eastern	10	2	1	10	15	38/50	
South Central	0	0	0	0	0	0/50	-
South Central II	0	1	0	0	0	1/50	1
Bogart	10	1	1	0	15	27/50	
Western Central	5	1	0	0	0	6/50	
Eastern Bay	15	3	1	10	15	44/50	
Western Bay	15	5	0	10	15	45/50	
Central Upper	15	5	0	10	15	45/50	
Eastern Upper	10	1	0	0	0	11/50	F
US 250	15	5		10	15	45/50	1
Sandusky Central	15	2		10	15	42/50	
Mason West	0	0	1	0	0	1/50	
Mason East	0	0	1	0	0	1/50	-

Route Name	Validity Score	Rank	Timeline Score	Estimated Planning Cost	Alternative Estimate	Total
Western Bay	45	1	short-term	\$ 388,135.60	NA	\$ 388,135.60
US 250	45	2	long-term	\$ 3,680,786.07	\$ 8,345.94	\$ 3,689,132.01
Central Upper	45	3	long-term	\$ 5,668,560.25	NA	\$ 5,668,560.25
Eastern Bay	44	4	short-term to mid-term	\$ 401,070.35	\$ 352,400.00	\$ 753,470.35
Sandusky Central	42	5	mid-term	\$ 478,864.43	NA	\$ 478,864.43
Perkins	42	6	mid-term	\$ 525,713.19	\$ 246,680.00	\$ 772,393.19
Eastern	38	7	mid-term	\$ 8,305,475.00	\$ 246,680.00	\$ 8,552,155.00
Bogart	27	8	short-term to mid-long term	\$ 150,480.00	\$ 834,594.00	\$ 985,074.00
Sailorway	25	9	mid-term	\$ 527,369.60	NA	\$ 527,369.60
Southern	17	10	short-term to mid-term	\$ 237,754.00	\$ 249,045.74	\$ 486,799.74

Surveys and Outreach Methods Early in the planning process a bicycle and pedestrian survey was conducted The information from these surveys were utilized under the recommended programs chapter and during the infrastructure recommendation scoring process Two public meetings were held (this being the second) The first public meeting was held on 10/21. Staff had materials present at the meeting and also had them posted online with a comment form. The first meeting consisted of a rough draft of Chapter's 2 (Goals), 3 (Existing Programs), 4 (Recommended programs), 5 (Existing Infrastructure), 6 (to be constructed Infrastructure), and 7 (Recommended Infrastructure). There were no additional comments received during the comment period (11/11) This meeting consists of the review of the entire draft plan. There will also be a comment period open until 12/30 and materials will also be posted online

Survey Results-Pedestrian Survey, 89 received

All surveys (including bicyclist) received were electronically recorded at FluidSurvey.Com No hard copies were submitted although they were available.



- Survey takers believed that installing more sidewalks (49%) followed by maintaining the current infrastructure (21%) and having more special events within walking distance (19%) would improve walking locally.
- Having non-motorized transportation options within the community was rated as very important to respondents. A community's walking amenities somewhat factored into vacation and travel decisions.
- Of those that walked 67% reported spending less than \$5 per trip and 17% around \$10 per trip. The average was around \$36/per trip. 51% reported that they would like to see more spent on walking amenities.
- Only 7% of respondents reported using the Sandusky Transit System.



50% of respondents indicated that they were between the ages of 41 to 60. In line with the bicyclist survey answers very few respondents were under the age of 25 or over the age of 80.

- Survey takers walked outside their homes the most weekly (49%) followed by daily (41%). They indicated that they walked over a mile (34%), followed by more than two miles (29%) and more than .5 a mile (27%).
- In sum, more amenities were desired with 24% wanting sidewalks followed by 19% wanting an increase in lighting.
- 94% of respondents indicated that they generally walked for recreation while 6% indicated that they walked to access transportation. Walkers generally walked to get somewhere "unspecified" followed by going to recreational areas. 11% indicated that they walked to go shopping.
- Walkers walked the most within the City of Sandusky (43%) followed by Perkins Township (19%) and the City of Huron (13%). Walkers stated that their walks generally ended within the City of Sandusky (45%) followed by Perkins Township (18%) and the City of Huron (10%).

Bicyclist Survey,90 received



78% of respondents indicated that they bicycled less than once a month. 95% indicated that recreation was the main reason why they rode their bicycles. 5% indicated that bicycling was their only form of transportation. The main destination of riders was for recreational purposes, although 10% reported using their bikes as a way to get to work.

56% of bicyclist reported that they generally traveled more than two miles or more, followed by 24% stating that they generally travel more than a mile. 40% of riders reported having a preference for riding on road and off road facilities followed by 35% stating they would rather ride strictly on the road.

 The majority of riders reported starting their trips in the City of Sandusky (36%) followed by Perkins Township (23%) and the City of Huron (13%). They ended their trips within the City of Sandusky (38%), Perkins Township (18%) and the City of Huron (14%).



• A community's bicycle amenities seem to play a minor role in vacation and travel decisions of survey takers, but having non-transportation options within the community was rated as being important.

89% of respondents reported that they **did not ride the Sandusky Transit System** while 11% reported that they did.

• On average 75% of respondents reported spending less than \$5 per trip and around 20% reported spending around \$20 per trip. This averaged to around \$10.50/trip.

56% of respondents indicated that they wanted more bicycle friendly infrastructure installed and 18% stated that they wanted more bicycle based special events.57% also stated that they believed that more should be spent on bicycling amenities. Survey takers indicated that they would like to see more multi-use pathways (21%), sidewalks (16%) and pavement markings (15%) locally.

Conclusion/Definitions

• The conclusion chapter ties up the plan

• The definition section explains some of the technical terminology and methods used throughout the plan

That's all Folks!

Appendices



- Three appendices were created:
- <u>Appendix A</u>: Public Outreach Information: public meeting minutes, announcements, comments, notices, surveys, project ranking sheets and presentations (resolution once passed)
- Appendix B: Steering Committee Data: minutes, presentations
- Appendix C: Cost estimates, cost tools

Next steps...

- Comments received from this meeting and during the comment period will be shared with the Bicycle and Pedestrian Advisory steering committee
- The committee will discuss incorporating these comments and then recommend the plan for approval to the Technical Advisory Committee and then the Policy Committee
- The plan will officially be considered passed when the Policy Committee passes a formal resolution
- The plan will be considered current for the next five years



Questions/Contact

Erie County Regional Planning Commission 2900 Columbus Avenue Sandusky, OH 44870 PH: 419.627.7792 Planning@ErieCounty.OH.Gov

Nicole Grohe, AICP Associate Planner PH: 419.627.7793 NGrohe@ErieCounty.OH.Gov



Nicole Grohe

From: Sent: To: Subject: Nicole Grohe Monday, January 27, 2020 12:35 PM 'Thomas Horsman' RE: Bike and Ped Plan

Tom it shouldn't be an issue, but I will put it in the public comment section just in case. TY

From: Thomas Horsman [mailto:thorsman@ci.sandusky.oh.us]
Sent: Thursday, January 23, 2020 12:17 PM
To: Nicole Grohe <NGrohe@eriecounty.oh.gov>
Subject: Bike and Ped Plan

Hi Nicole,

There are a couple quick questions that we had about things in the Bike/Ped Plan. First, I noticed that the route for the Sandusky Bay Pathway (map below) is shown to go down Curran Street, instead of up to Battery Park across a bridge. I don't think a minor detail like that really matters in the grand scheme of things, but just wanted to make sure.

Also, in terms of the priority rankings, we was curious if there were any specific factors that led to the Western Bay section being ranked as top priority.

Thanks!

Tom



Map 13G: Eastern Bay Route



Tom Horsman | Assistant Planner PLANNING DEPARTMENT 240 Columbus Ave | Sandusky, OH 44870 T: 419.627.5715 | F: 419.627.5945 www.cityofsandusky.com



NOTICE: This electronic message transmission and all attachments transmitted with it are intended for the use of the individual or entity that is the intended recipient and may contain legally privileged, protected, or confidential information. If you are not the designated recipient please be aware that any dissemination, distribution or copying of this communication is strictly prohibited. If you have received this electronic transmission in error, please notify us by telephone (419.627.5844), collect, or by reply electronic mail and promptly destroy the original transmission and any copies. Delivery of this message and any attachments to any person other than the intended recipient(s) is not intended in any way to waive confidentiality or a privilege. Thank you. Law Department, City of Sandusky, Ohio.



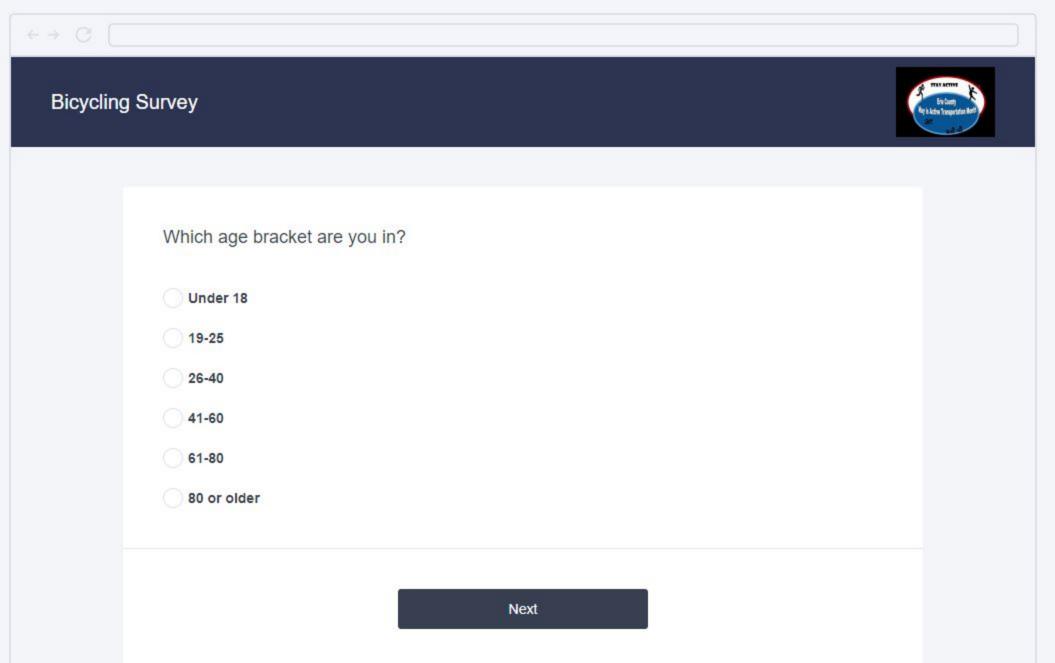


Erie County, Ohio is currently updating their Bicycle and Pedestrian Plan through the Planning Department. The data collected from this survey will be used to assist staff in understanding what elements should be included in the plan and what reccomendations would be benefical to the county.

Submit to:

Erie County Regional Planning 2900 Columbus Avenue Sandusky, OH 44870 or e-mail at planning@eriecounty.oh.gov





Bicycling Survey		Bis Sacras Bis Sach By 8 keine Teosperation
	How often do you use a bicycle to get to your destination?	
	Uless than once a month	
	Daily	
	Next	





Why do you bicycle?

For recreation

To access transportation

It is my only form of transportation



The majority of your destinations when bicycling are
to go shopping
to school
to work
to the bus stop
Other-please write in below



Please indicate on average how far you go per round trip on your bike.

I do not bicycle

Less than .25 a mile

More than .5 miles

More than one mile

More than two miles

Bicycling St



How do you prefer to ride?

On road

Off road

A mix of both

I don't



*

Where do you normally start the majority of your trips from?

City of Sandusky

Perkins Township

City of Huron

Huron Township

City of Vermilion

Village of Kelleys Island

Village of Bay View

Village of Milan

Village of Berlin Heights

Village of Castalia

Somewhere outside Erie County

Other-please write in below



Where do you end the majority of your trips? City of Sandusky Perkins Township City of Vermilion City of Huron

Huron Township

Village of Milan

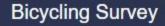
Village of Bayview

Village of Castalia

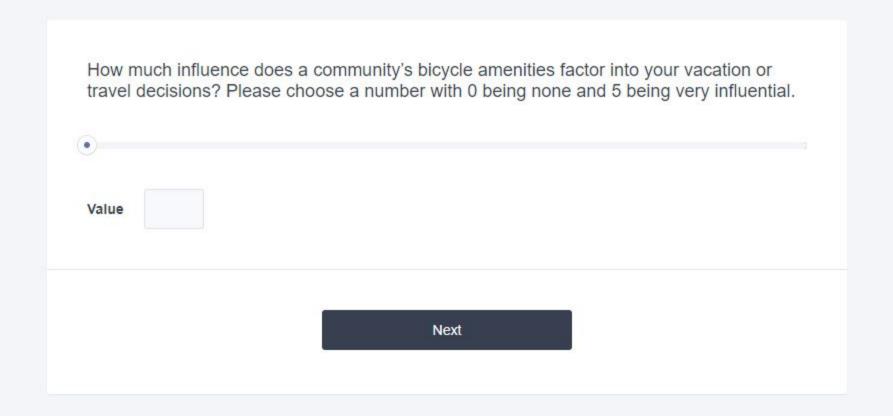
Village of Kelleys Island

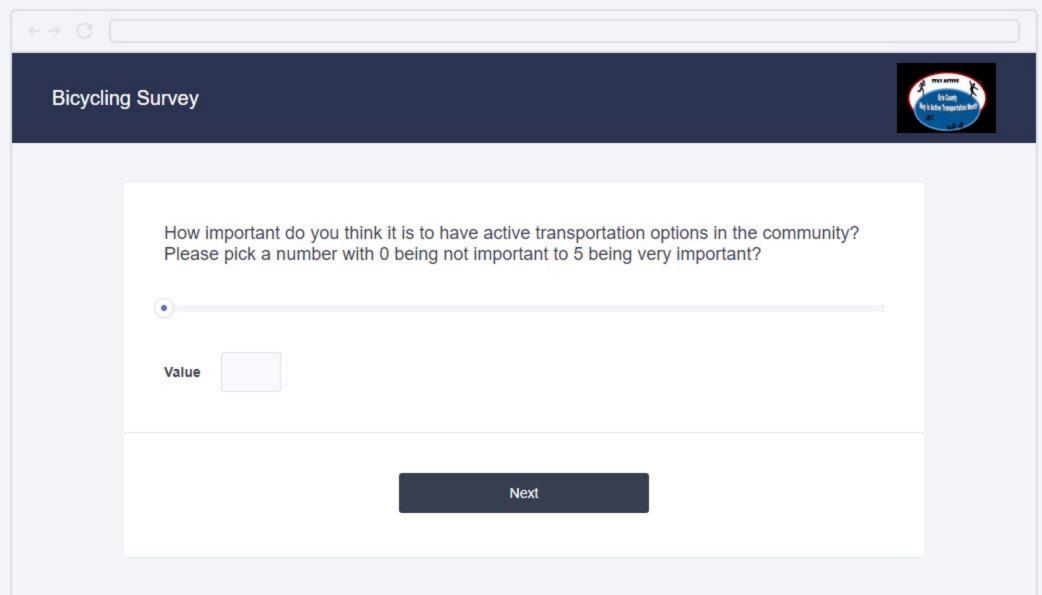
Other area outside Erie County

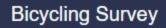
Other-please write in below







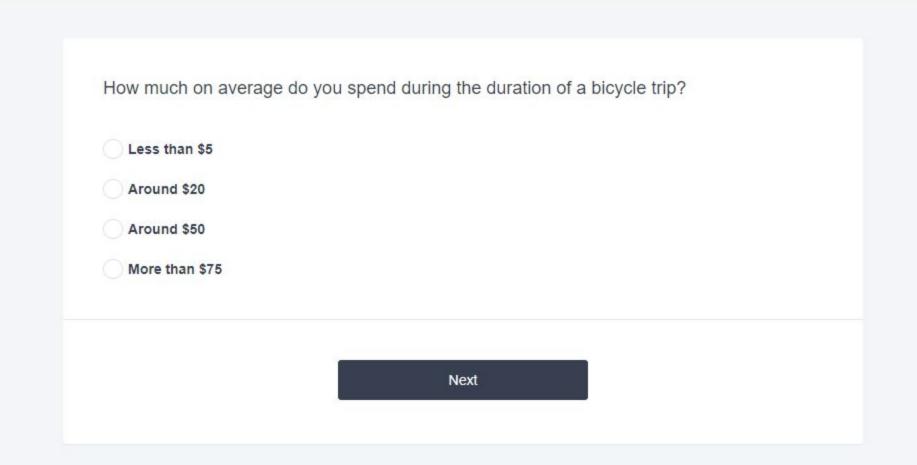






Do you eve	r use the Sand	usky Transit Sy	stem?	
Frequenti	w.			
Sometime				
Not at all				
	n taka mu hiavala	with me		
Tes, Teve	n take my bicycle	with me		









What ideas do you have to make Erie County's bicycling experience better?

Characters Needed: 2

Characters Remaining: 500



What do you think would improve bicycling as an active method of transportation in Erie County? Choose as many as you'd like.

Installing more bicycle friendly infrastructure

Providing more bicycle education materials and safety classes

Maintaining the current bicycling infrastructure

Having more special events involving bicycles

Other-please write in below

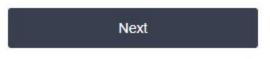


Do you think that the current local spending on bicycle amenities is sufficient?

I think it is ok

I think it is too much

I think we should be dedicating more





Which bicycling amenities would you like to see more of? Choose as many as you would like

I think it is ok how it is

Sidewalks

Push buttons at signalized crossings

Lighting

Way finding signage

Pavement markings

Bicycle Racks

Median Refuge Island

Multi-use pathways

Designated bicycle boxes at intersection

Other-Please write in below



Did you know that the Erie County MPO has a website dedicated to walking and bicycling in Erie County? <u>https://www.eriecounty.oh.gov/ErieCountyActiveTransportation.aspx</u>

Yes

No

Submit







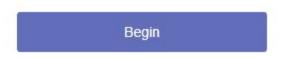
Thank you for taking our survey. If you have Facebook please follow our page at Erie County, OH .

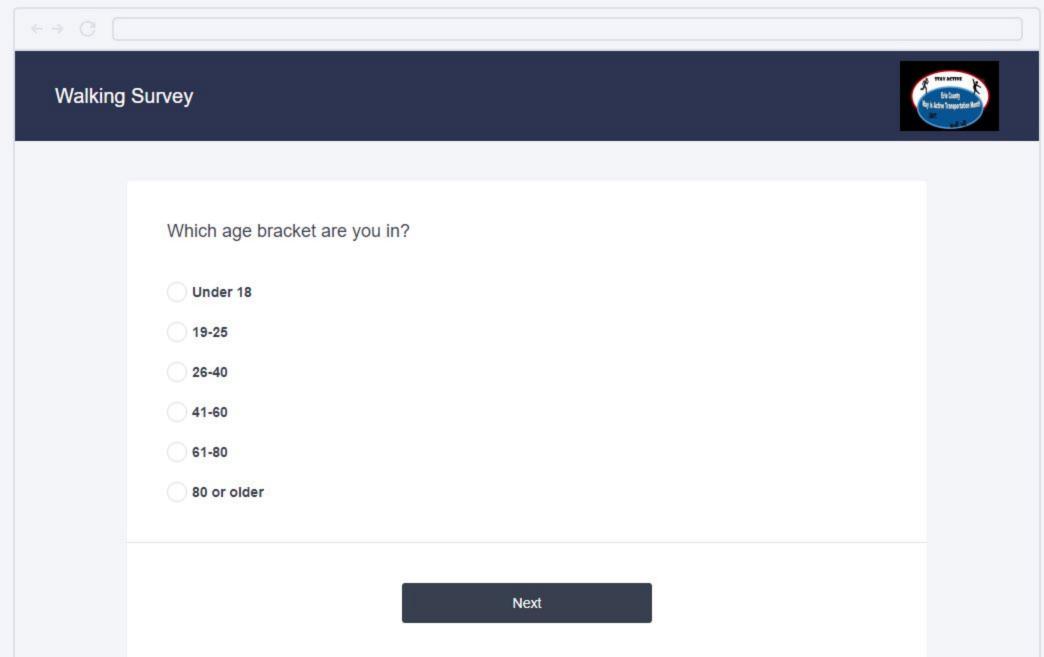
Walking Survey



Erie County, Ohio is currently updating their Bicycle and Pedestrian Plan through the Planning Department. The data collected from this survey will be used to assist staff in understanding what elements should be included in the plan and what reccomendations would be benefical to the county.

Submit to: Erie County Regional Planning 2900 Columbus Avenue Sandusky, OH 44870 or e-mail at planning@eriecounty.oh.gov







Walking Survey



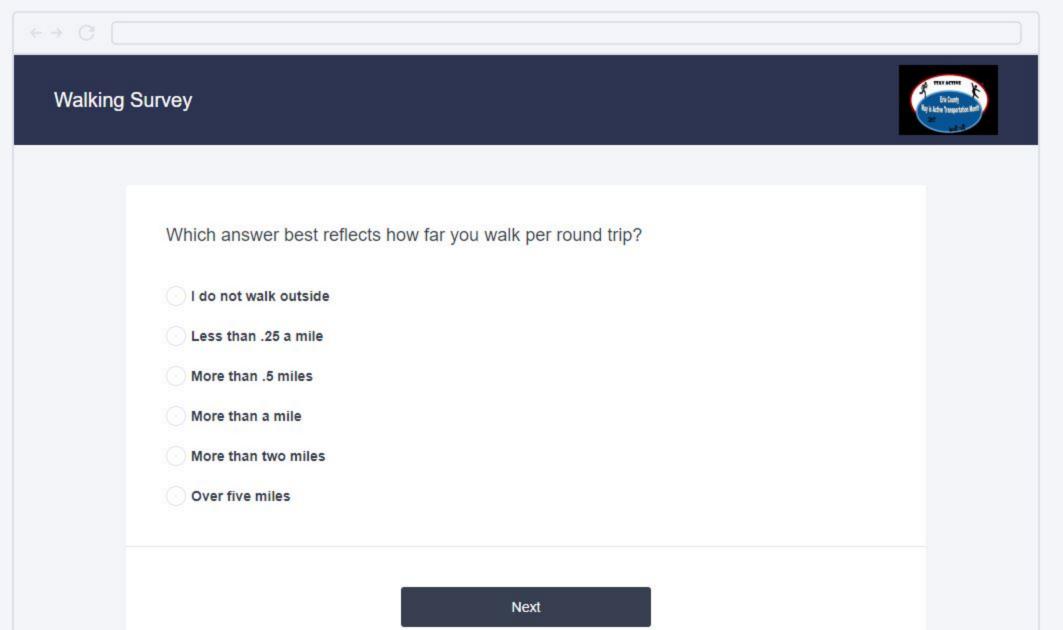
How often do you walk outside of your home?

Less than once a month

Weekly

Daily







Which walking amenities would you like to see more of? Choose as many as you would like

I think it is ok how it is

Sidewalks

Cross walks

Push buttons at signalized crossings

Lighting

Signage

Multi-use pathways

Street furniture

Median refuge islands

Other-please write in below

Walking Survey

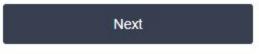


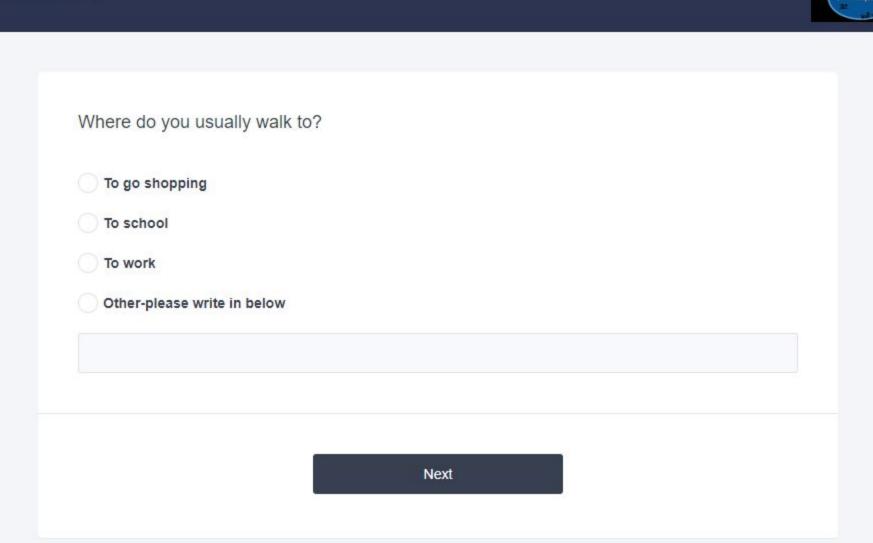
Why do you walk?

For recreation

To access transportation

It is my only form of transportation





STAT ACTIN

let is Active Transports

Walking Survey



Where do you normally start the majority of your walks from?
City of Sandusky
Perkins Township
City of Huron
Huron Township
City of Vermilion
Village of Kelleys Island
Village of Bay View

Village of Milan

Village of Berlin Heights

Village of Castalia

Somewhere outside Erie County

Other -please write in below



Where do the majority of your trips end?

City of Sandusky

Perkins Township

City of Huron

Huron Township

City of Vermilion

Village of Bay View

Village of Castalia

Village of Milan

Village of Kelleys Island

Somewhere outside Erie County

Other -please write in below



What do you think would improve walking as an active method of transportation in Erie County? Choose as many as you'd like.

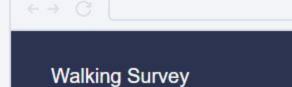
Installing more walking friendly infrastructure

Distributing more walking education material and hosting walking safety classes

Maintaining the current walking infrastructure

Having more special events within walkable distances

Other -please write in below



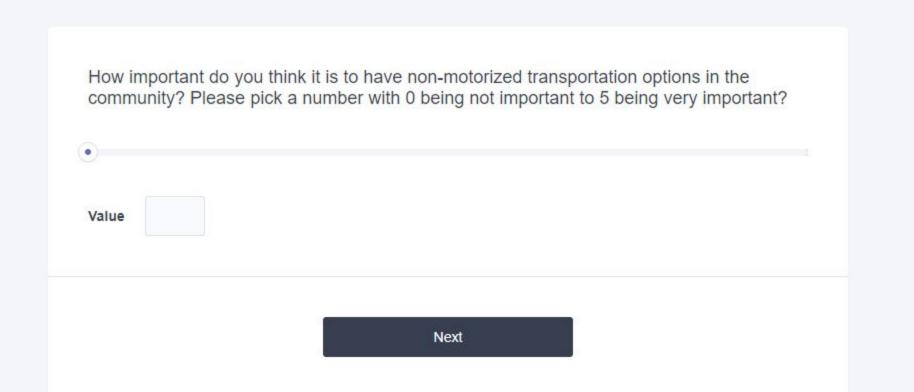



What ideas do you have to make Erie County's walking experience better?

Characters Needed: 2

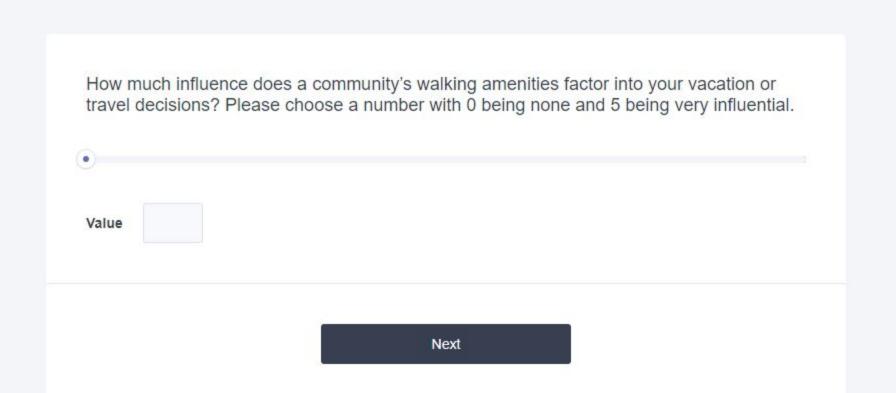
Characters Remaining: 500



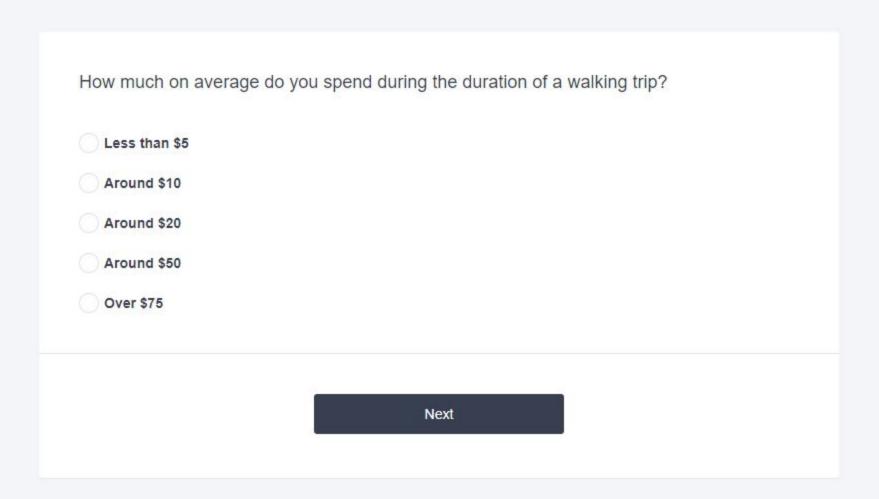














Do you think that the local spending amount on pedestrian amenities is sufficient?

I think it is ok

I think it is too much


I think we should be dedicating more



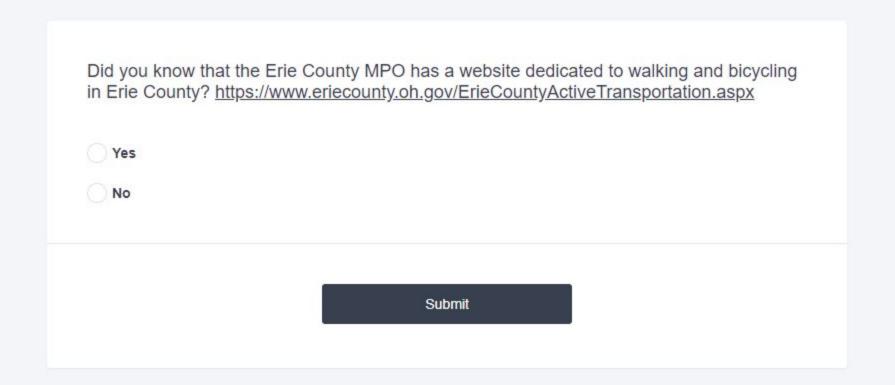
Walking Survey



All the time		
Sometimes		
Never		





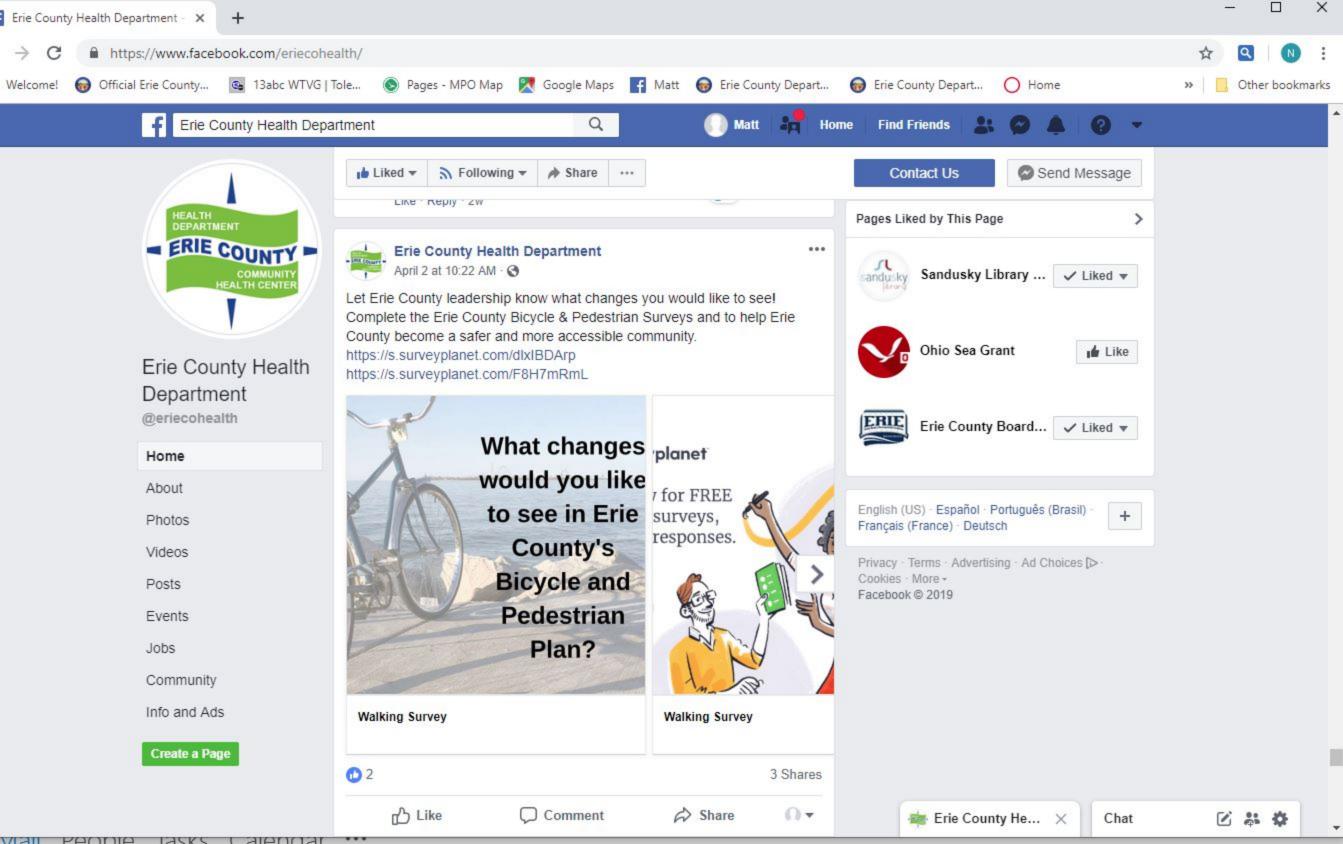


Walking Survey





Thank you for taking our survey. If you have Facebook please follow our page at Erie County, OH .



rie County Department of Regio 🗙 🕂			
C https://www.eriecounty.oh.	gov/ErieRegionalPlanningCommission.aspx		
elcome! 👩 Official Erie County 💽 13ab	oc WTVG Tole 💿 Pages - MPO Map 🛛 🔀 Google N	Maps 📑 Matt 😝 Erie County Depart 😝 Erie County Depart 🚫 Home 📓 Governn	ment offices
	Erie County Department of Regional Planning and Development	New! Erie County Bicycle and Pedestrian Plan Update: Survey Takers Wanted!	
	Economic Development Information	Who? The Erie County Regional Planning Commission's Metropolitan Planning Organization staff is currently updating the Bicycle and Pedestrian Plan.	
	Planning Commission		
	Metropolitan Planning Organization (MPO)	What? Staff and the plan steering committee have created two surveys as a way to gather input from both bicyclist and walkers.	
	Zoning and Jurisdictional Information	Where? It is available on SurveyPlanet.Com until May 19th, 2019. Hard copies of the survey and 2014 plan can be acquired	
	Housing & Community Development	by contacting the Erie County Regional Planning Commission by phone 419.627.7792, or e-mail planning@eriecounty.oh.gov	CUR
	Erie County Land Reutilization Corporation	Click here for the Pedestrian Survey	Bicycl Bicycl ERPC
	Flood Plain		Title V Title V
	Reports And Documents	Click here for the Bicyclist Survey	Public
	Grant Applications and Other Forms	Why? The purpose of these surveys are to gather information from the local bicycle and pedestrian community. We would	Public
	ERPC FAQs	love to hear your opinion on where you think planning efforts should be focused. A public meeting will be held later this year	Erie C Erie C
		<u>presenting the findings from the surveys as well as providing</u> an overview of the plan update process.	Help Everyt
		The Erie County Department of Planning and Development provides the following services for political jurisdictions that are members of the Erie Regional Planning Commission:	Erie C FEMA Ohio I
		Planning Services	Gohio DOT/E





3rd Floor, County Services Center 2900 Columbus Avenue Sandusky, OH 44870 Phone: 419-627-7792 Fax: 419-627-6670 Email: Planning@eriecounty.oh.gov

Hours: 8 a.m. - 4:30 p.m. Monday - Friday (Closed Holidays)

RENT NEWS

le and Pedestrian Safety Presentation le and Pedestrian Safety Presentation

MPO Draft SFY 2020 Work Plan

VI Plan Update Draft VI Plan Update Draft

: Involvement Plan Update Draft : Involvement Plan Update Draft

Notice Title VI Policy Notice Title VI Policy

County Getting Around Guide 2018/2019 County Getting Around Guide 2018/2019

pful Links

thing ERPC Web Map

County Census Information

Map Service Center

Housing Locator

Commute - Rideshare

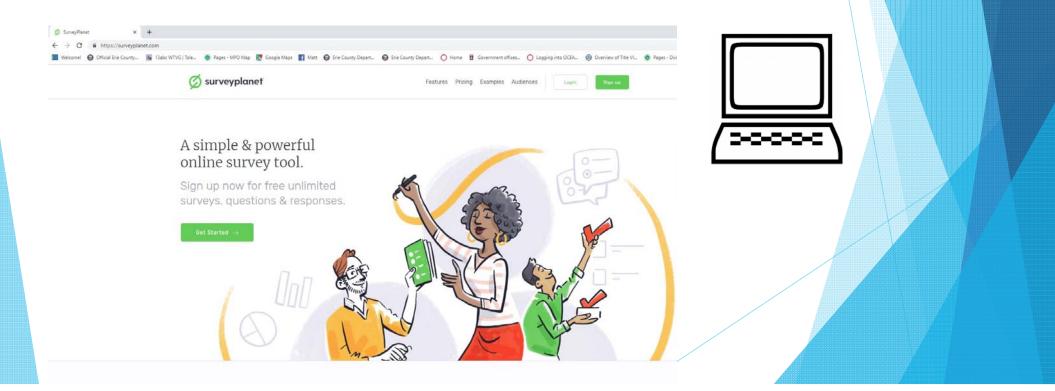
DOT/ERPC MPO Traffic Count Database

Kids and Planning

Bicycle and Pedestrian Survey Results, 2019 Erie Regional Planning Commission Metropolitan Planning Organization

Background

- During the creation of the 2019 Bicycle and Pedestrian Plan Update two surveys were created in order to gather public input on bicycling and walking amenities and behavior.
- The surveys were hosted on surveyplanet.com for the entire month of April and half of the month of May.



Methodology

- Hard copies and links to the surveys online were distributed at numerous events during Active Transportation Month activities including at informational display tables, via social media outlets and also during several MPO presentations.
- The questions were in multiple formats including multiple choice, sliding scale and essay.
- The walking survey consisted of 16 questions. 89 surveys were taken.
- The bicycling survey consisted of 17 questions. 90 surveys were taken.







Summary-Bicyclist Survey Highlights

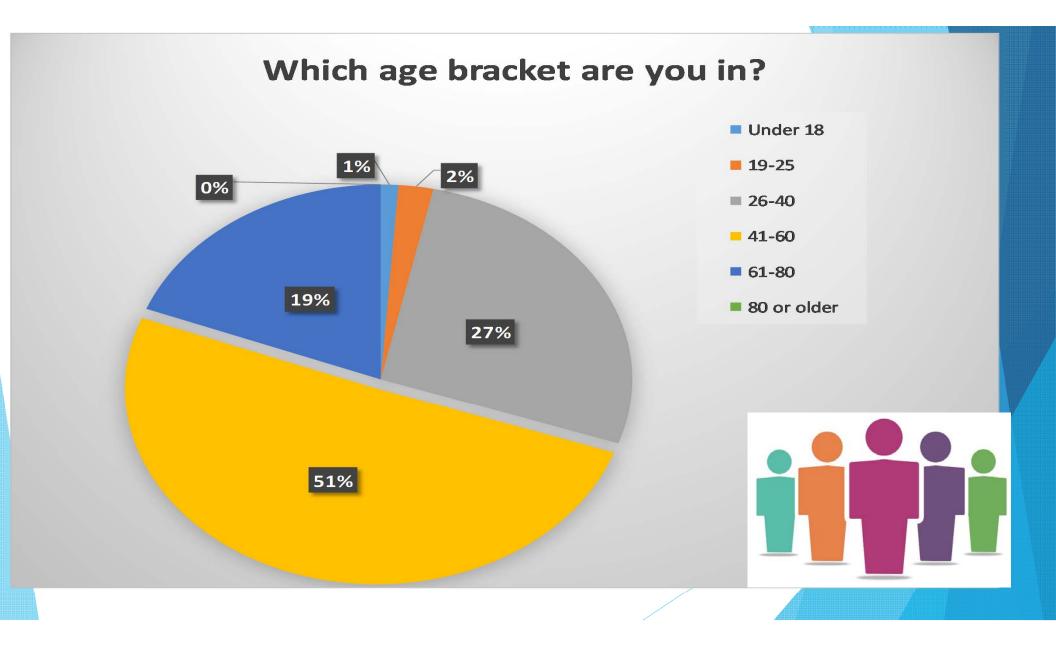
- The majority of survey takers were between the ages of 41 to 60 (51%). Very few reported being under the age of 25, or older than 80.
- 78% of respondents indicated that they bicycled less than once a month. 95% indicated that recreation was the main reason why they rode their bicycles.
 5% indicated that bicycling was their only form of transportation. The main destination of riders was for recreational purposes, although 10% reported using their bikes as a way to get to work.
- 56% of bicyclist reported that they generally traveled more than two miles or more, followed by 24% stating that they generally travel more than a mile.
 40% of riders reported having a preference for riding on road and off road facilities followed by 35% stating they would rather ride strictly on the road.
- The majority of riders reported starting their trips in the City of Sandusky (36%) followed by Perkins Township (23%) and the City of Huron (13%). They ended their trips within the City of Sandusky (38%), Perkins Township (18%) and the City of Huron (14%).

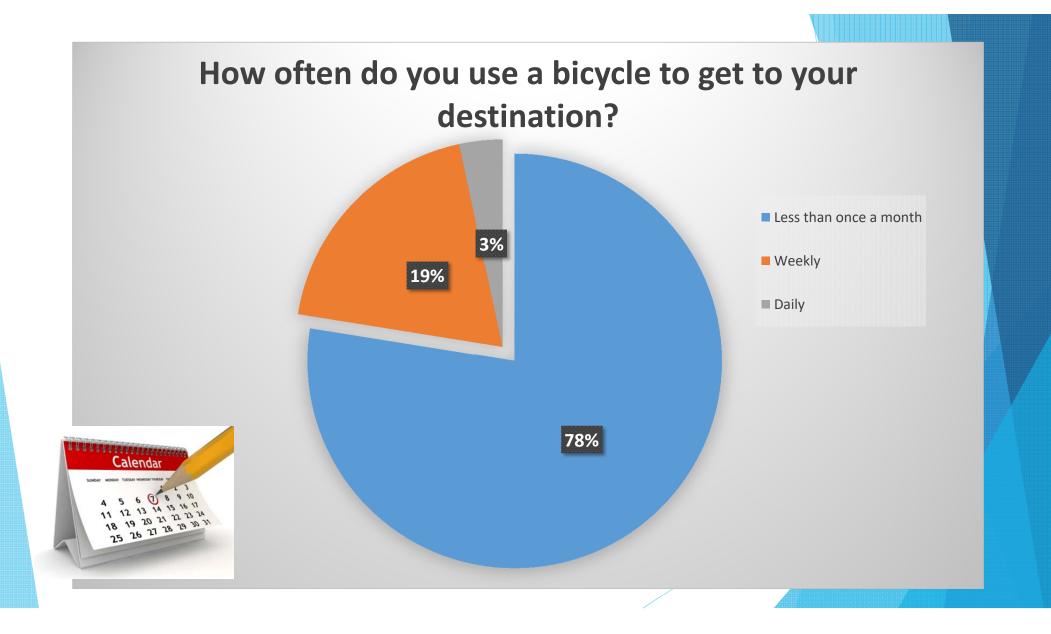


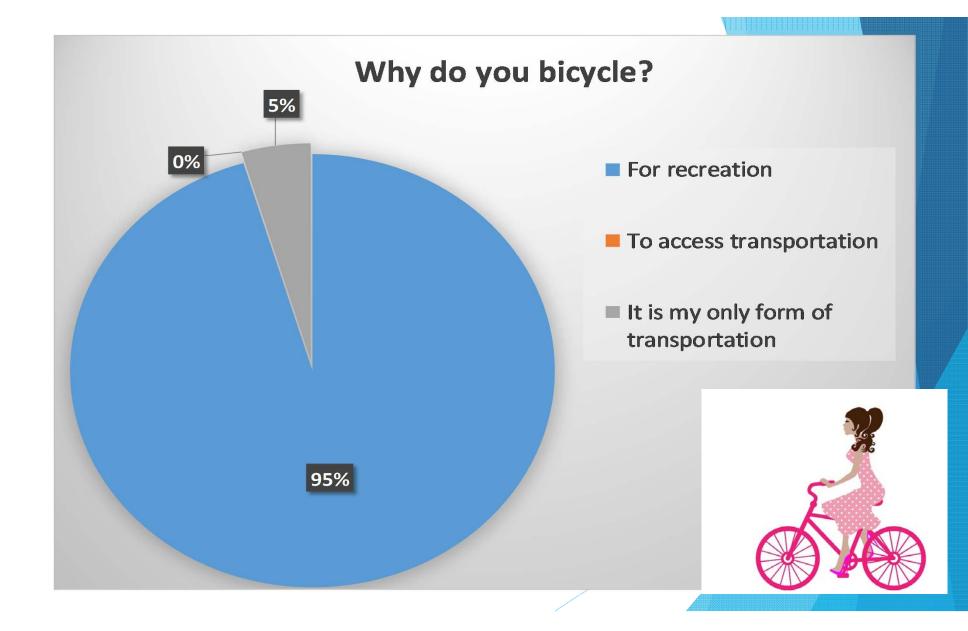
- A community's bicycle amenities seem to play a minor role in vacation and travel decisions of survey takers, but having non-transportation options within the community was rated as being important.
- 89% of respondents reported that they did not ride the Sandusky Transit System while 11% reported that they did.
- On average 75% of respondents reported spending less than \$5 per trip and around 20% reported spending around \$20 per trip. This averaged to around \$10.50/trip.
- 56% of respondents indicated that they wanted more bicycle friendly infrastructure installed and 18% stated that they wanted more bicycle based special events.57% also stated that they believed that more should be spent on bicycling amenities. Survey takers indicated that they would like to see more multi-use pathways (21%), sidewalks (16%) and pavement markings (15%) locally.

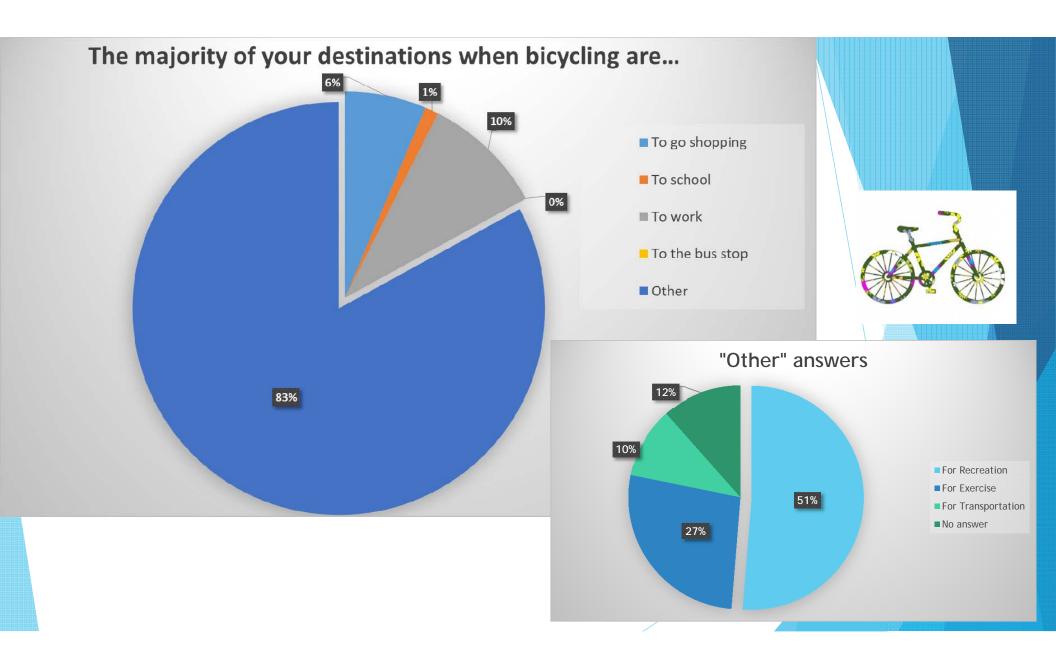
84% of respondents did not know about the Erie County's Facebook page.

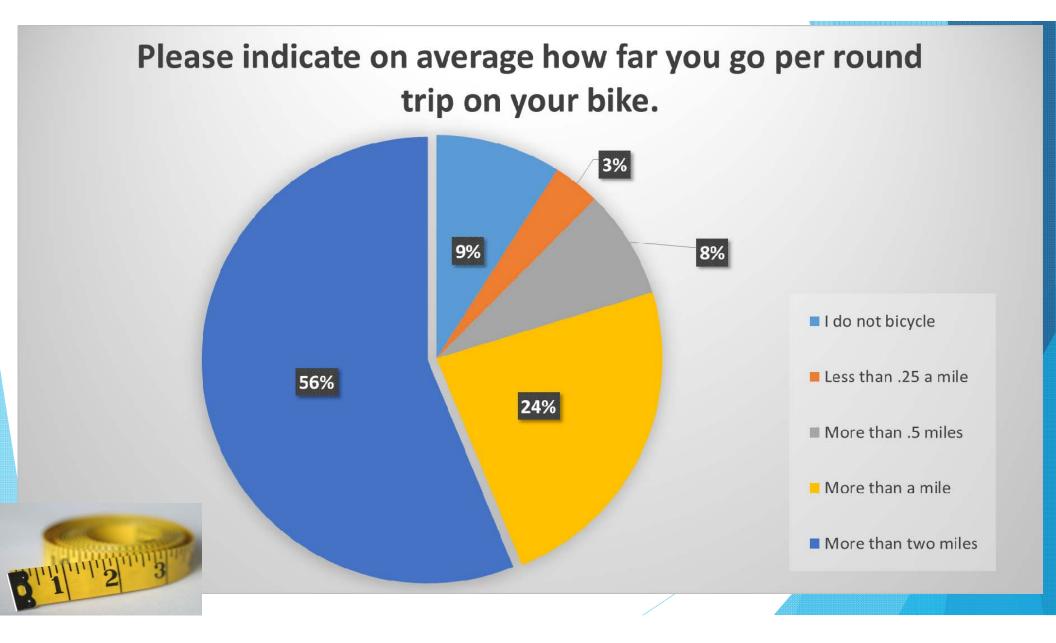


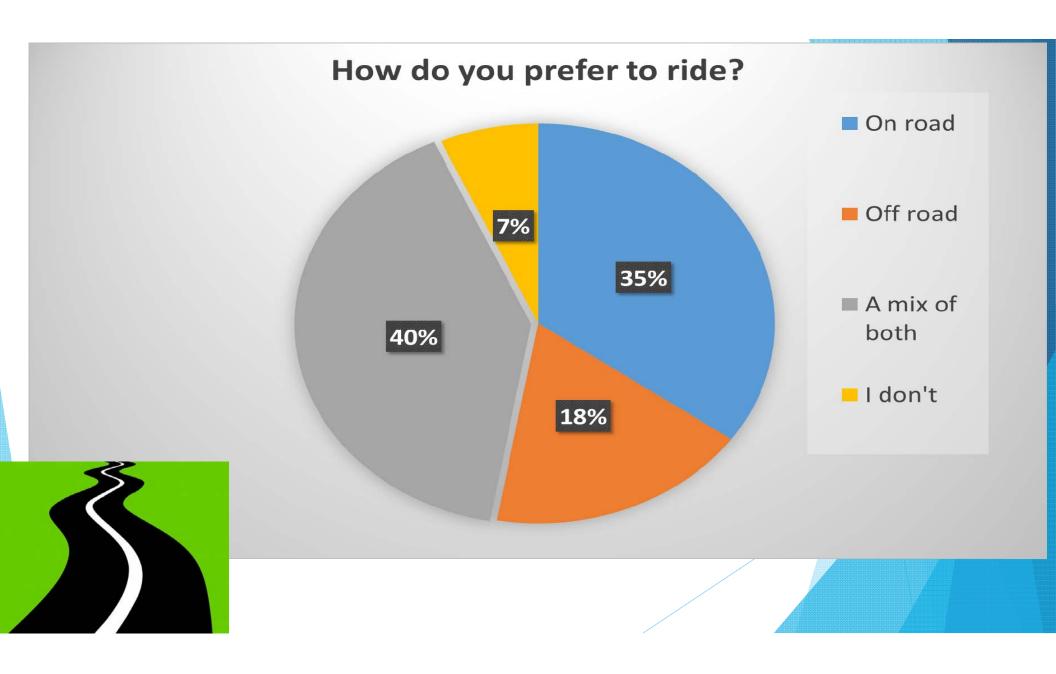


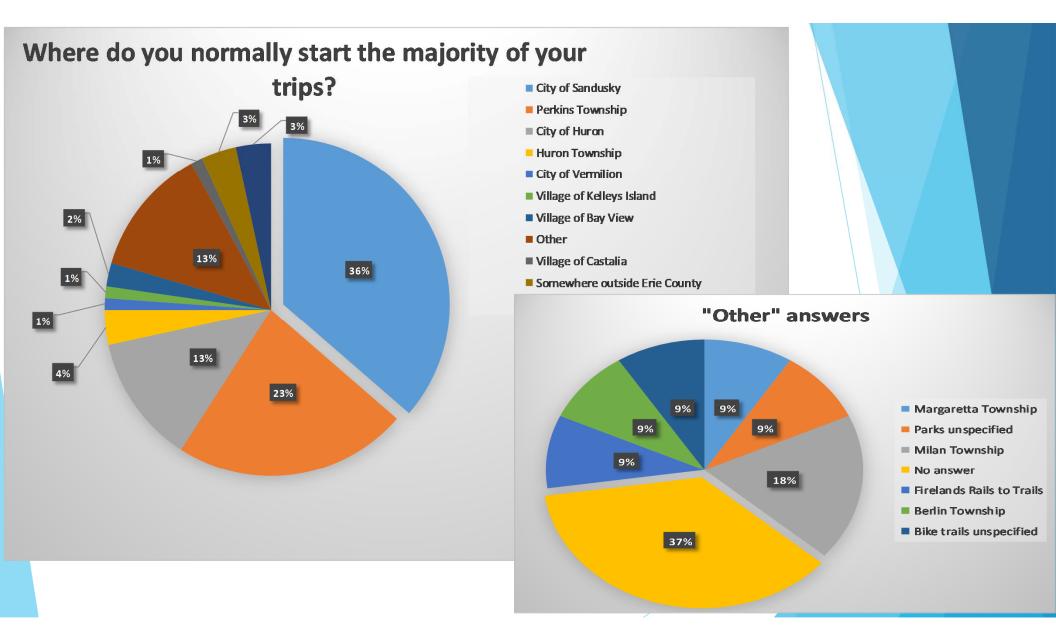


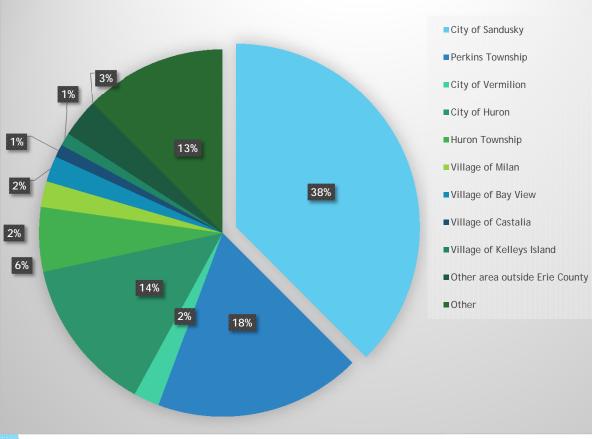







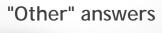


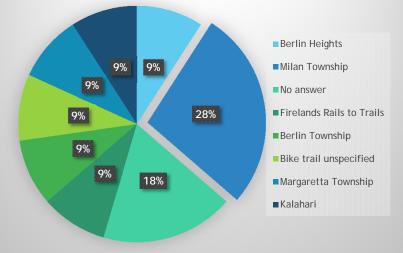




Where do you end the majority of your trips?







How much influence does a community's bicycle amenities factor into your vacation or travel decisions? Please choose a number with 0 being none and 5 being very influential.

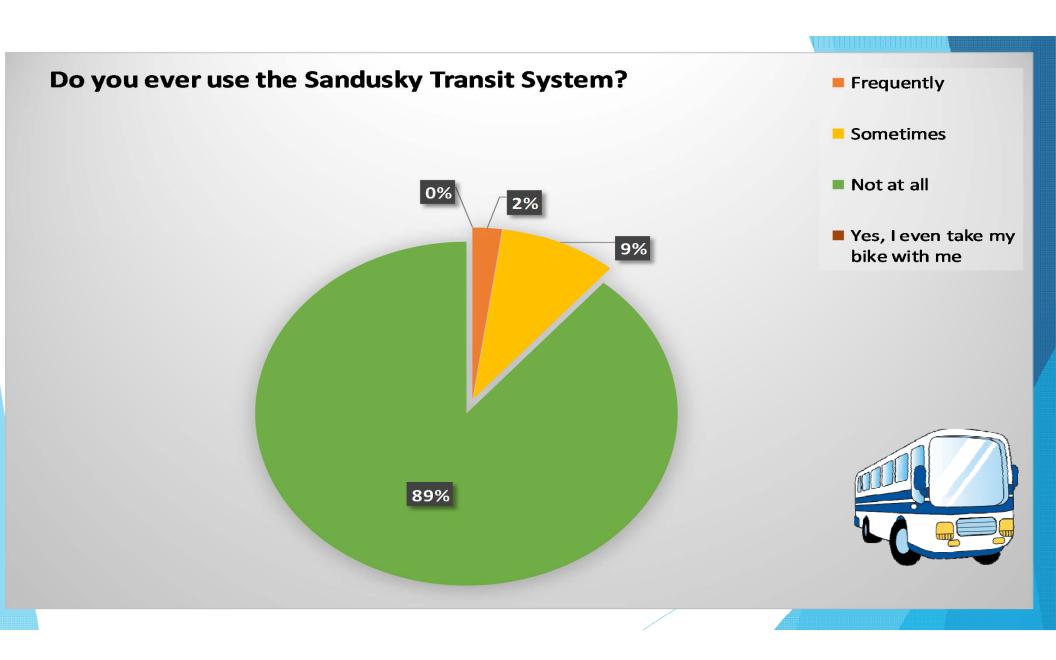


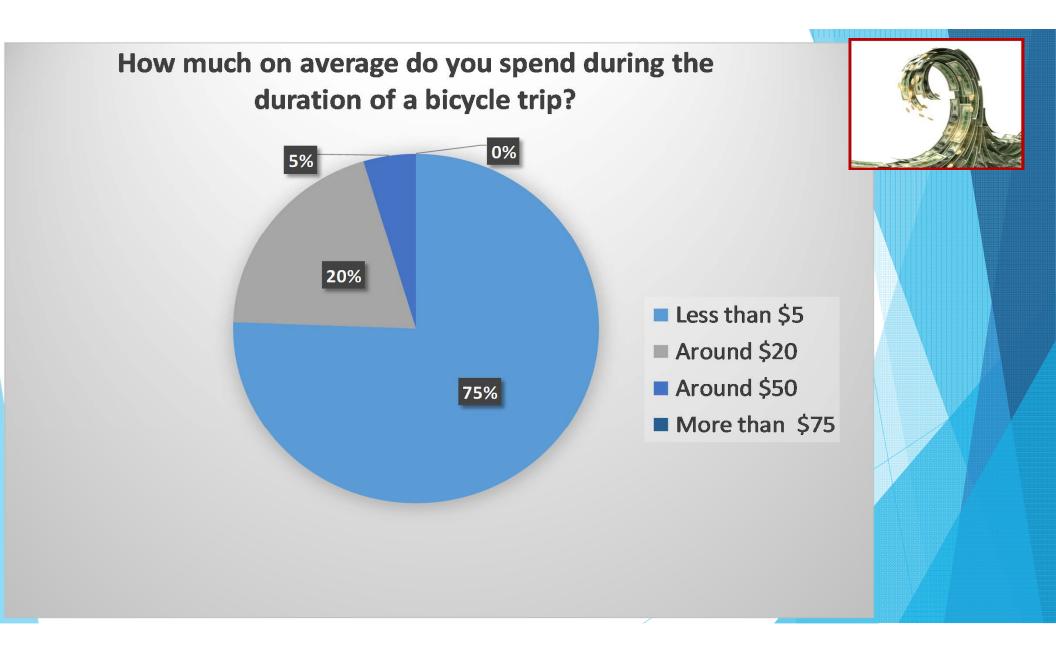


How important do you think it is to have non-motorized transportation options in the community? Please pick a number with 0 being not important to 5 being very important?

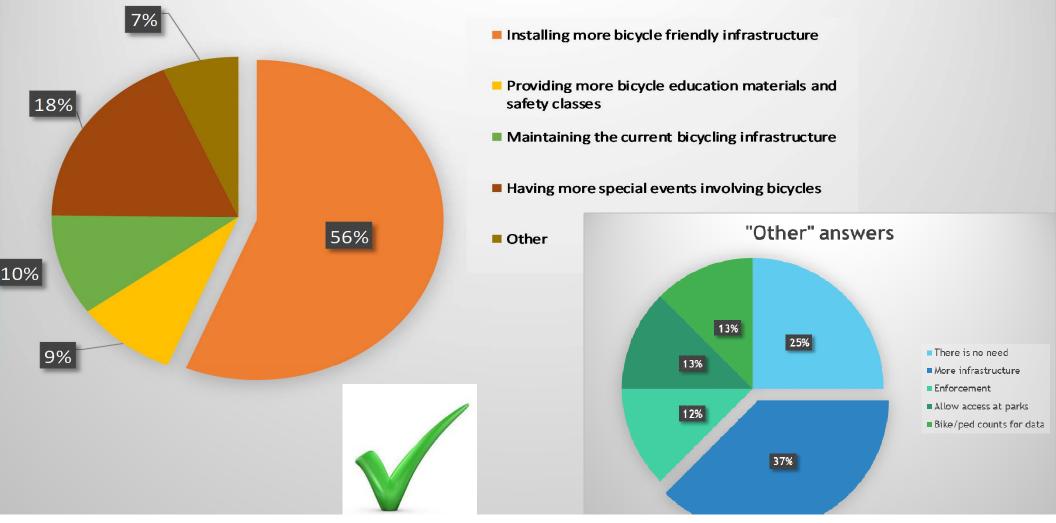


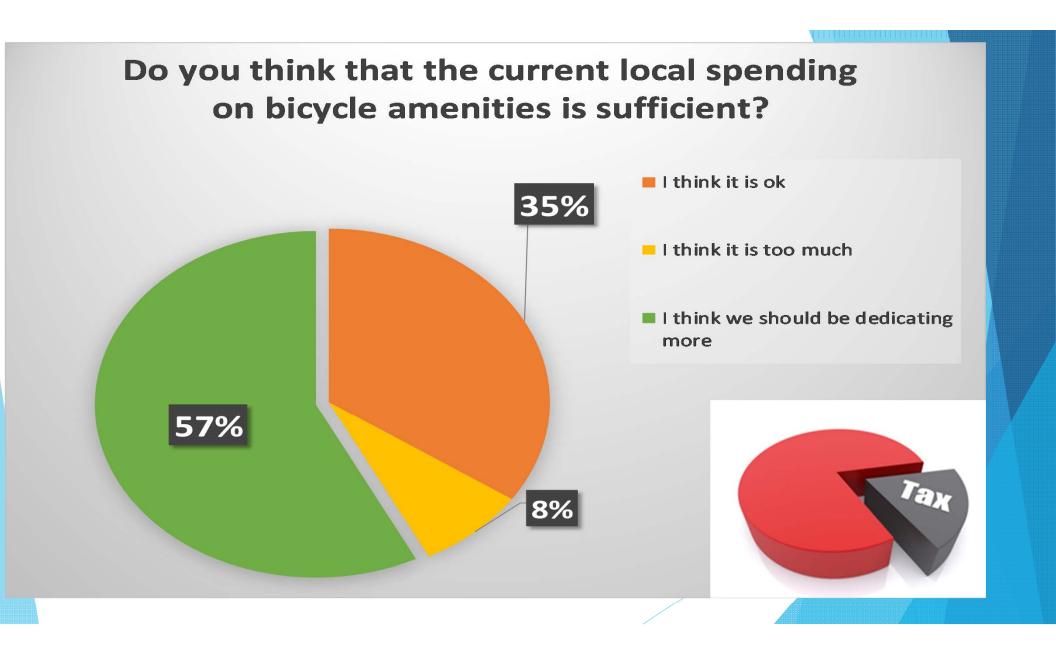






What do you think would improve bicycling as an active method of transportation in Erie County? Choose as many as you'd like.



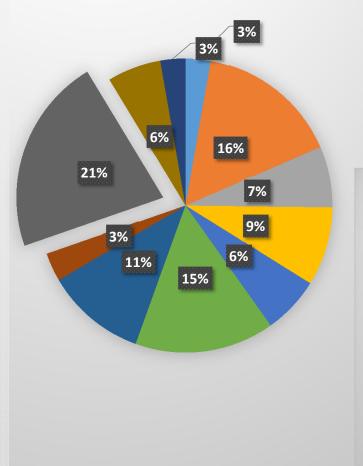


Which bicycling amenities would you like to see more of? Choose as many as you would like

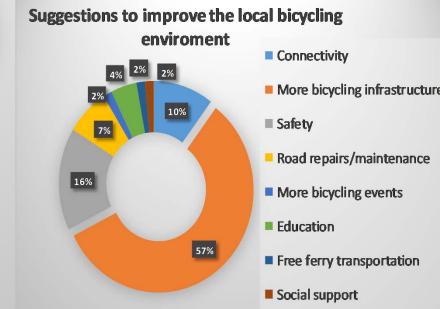
- I think it is ok how it is
- Sidewalks
- Push buttons at signalized crossings
- Lighting
- Way finding signage
- Pavement markings
- Bicycle racks

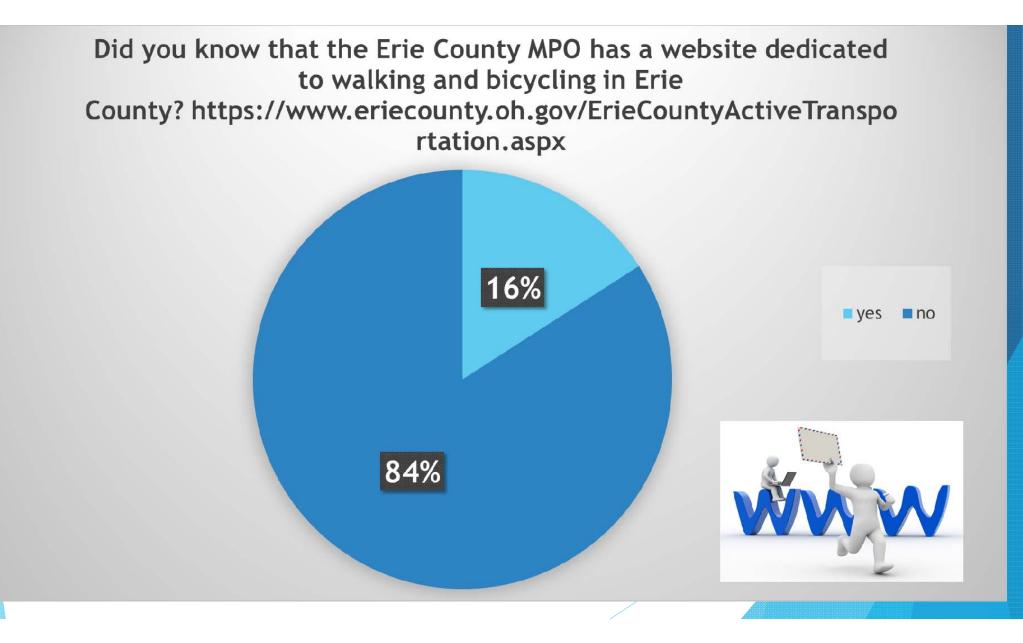
Other

- Median refuge island
- Multi-use pathways
- Designated bicycle boxes at intersections



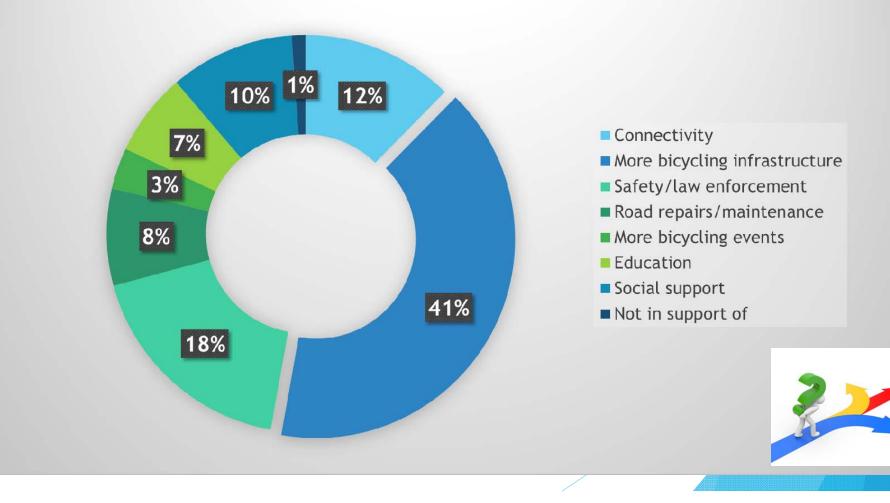






Comments


Suggestions to improve the local bicycling enviroment



2013 vs. 2019 Survey Results

- Since staff performed a similar survey in 2013 for the bicycle and pedestrian plan update this data was reviewed for trends.
- More bicyclist took the 2019 (90) survey than the 2013 (81) one.
- Bicyclist in 2013 reported riding more often with a few times a week the most common choice (38%).
- There was an increase from 2013 in which a bicycle was the survey taker's only form of transportation (0% up to 5%).
- Safety concerns were brought up more frequently in the 2013 surveys.

Overall, results were consistent between the two surveys.



Pedestrian Survey Results



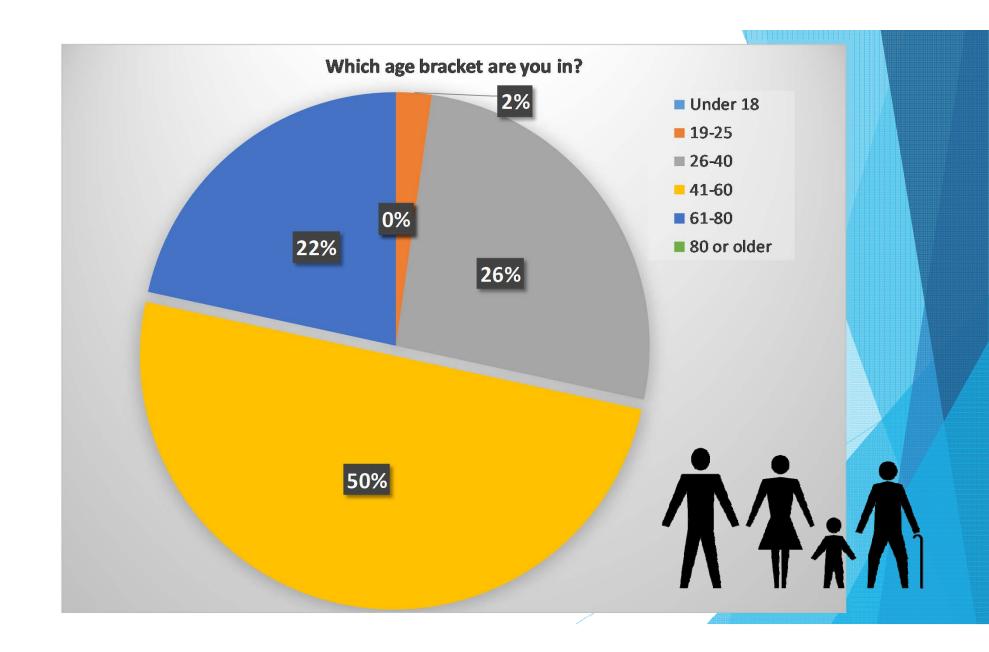
Summary-Walking Survey Highlights

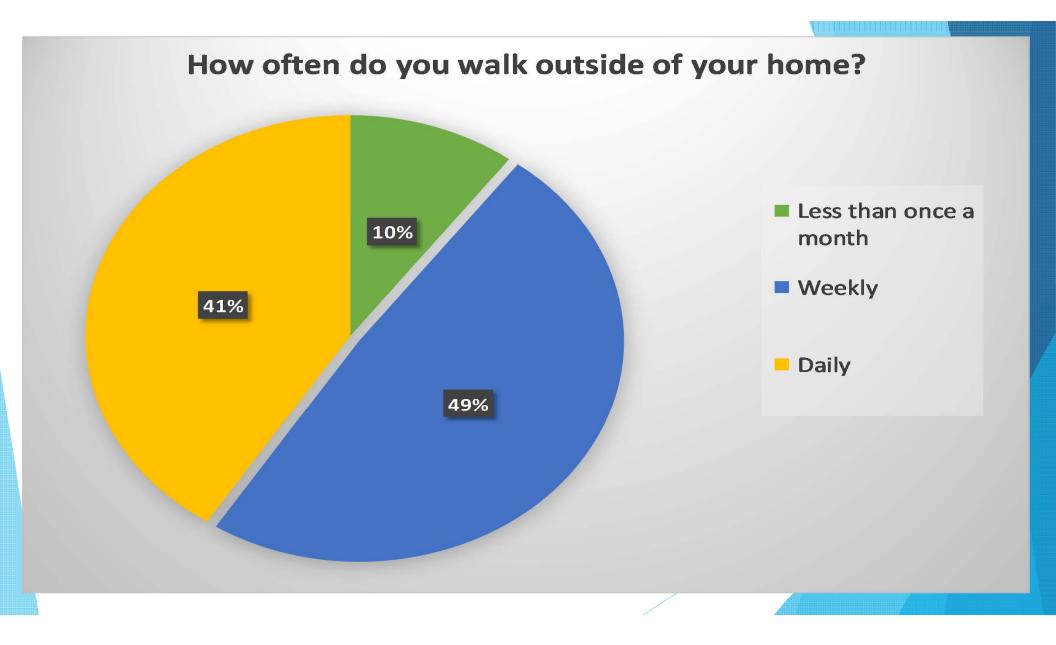
- The majority of respondents indicated that they were between the ages of 41 to 60 (50%). In line with the bicyclist survey answers very few respondents were under the age of 25 or over the age of 80.
- Survey takers walked outside their homes the most weekly (49%) followed by daily (41%). They indicated that they walked over a mile (34%), followed by more than two miles (29%) and more than .5 a mile (27%).
- In sum, more amenities were desired with sidewalks (24%) listed as the most in demand followed by an increase in lighting (19%).

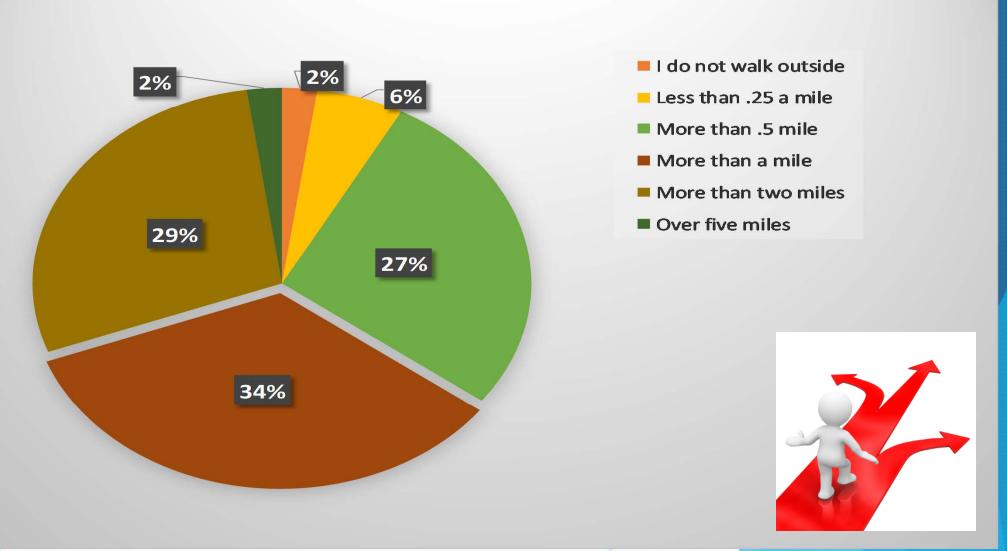
94% of respondents indicated that they generally walked for recreation while 6% indicated that they walked to access transportation. Walkers generally walked to get somewhere "unspecified" followed by going to recreational areas. 11% indicated that they walked to go shopping.



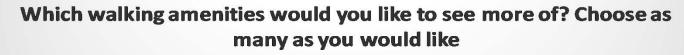
- Walkers walked the most within the City of Sandusky (43%) followed by Perkins Township (19%) and the City of Huron (13%). Walkers stated that their walks generally ended within the City of Sandusky (45%) followed by Perkins Township (18%) and the City of Huron (10%).
- Survey takers believed that installing more sidewalks (49%) followed by maintaining the current infrastructure (21%) and having more special events within walking distance (19%) would improve walking locally.
- Having non-motorized transportation options within the community was rated as very important to survey takers. A community's walking amenities somewhat factored into vacation and travel decisions.
- Those that walked reported spending less than \$5 per trip (67%) and around \$10 (17%). The average was around \$36/per trip. The majority reported that they would like to see more spent on walking amenities (51%).
 - Only 7% of survey takers reported using the Sandusky Transit System. 77% of respondents reported that they were not aware of Erie County's Facebook page.

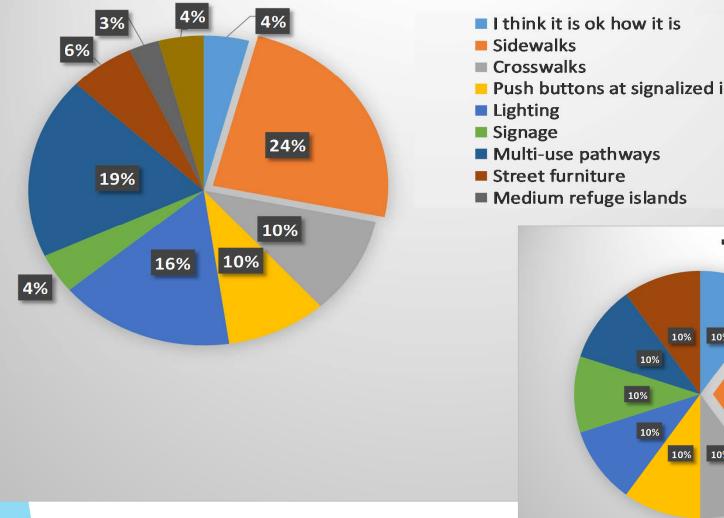


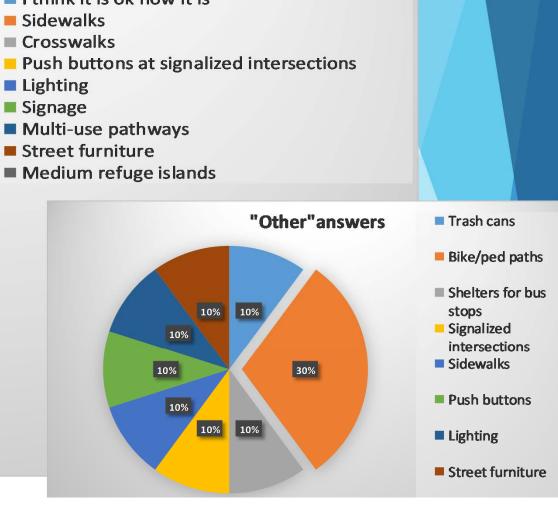


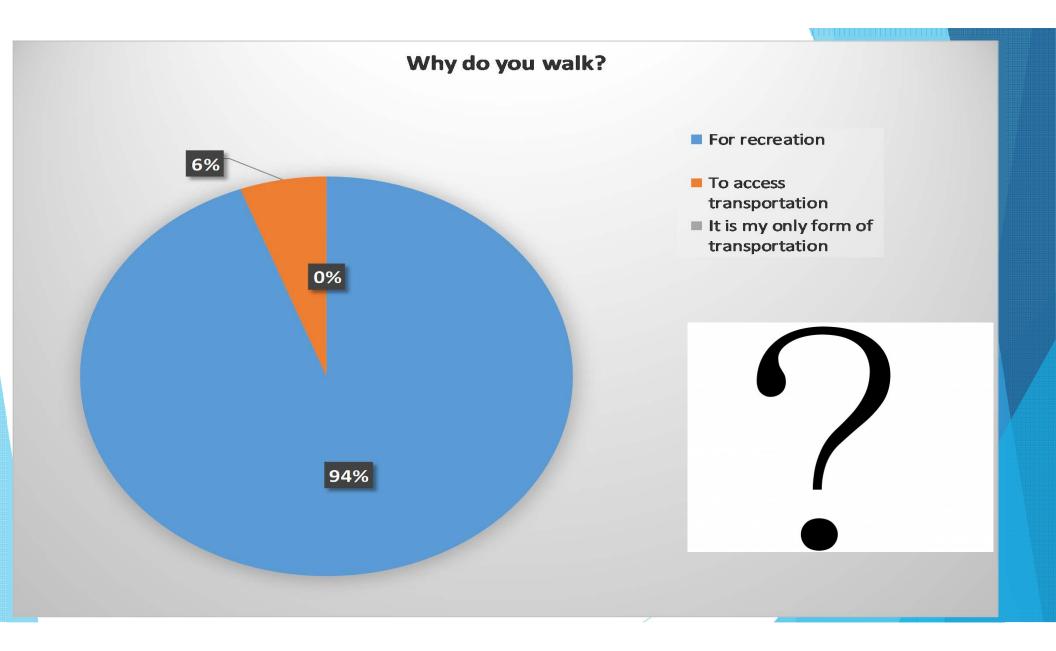


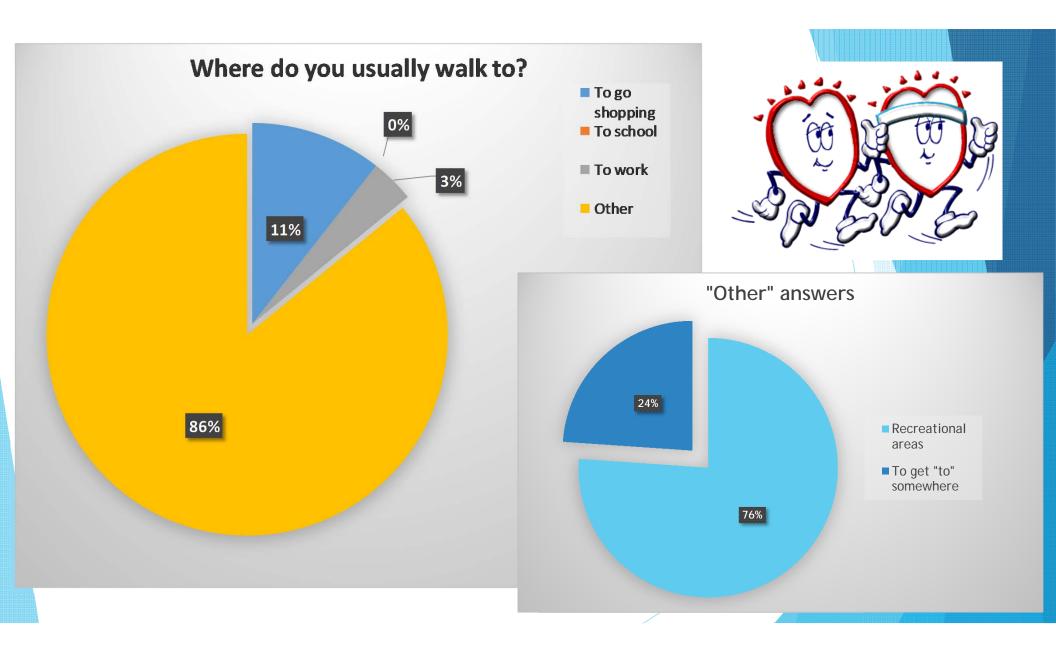
Which answer best reflects how far you walk per round trip?

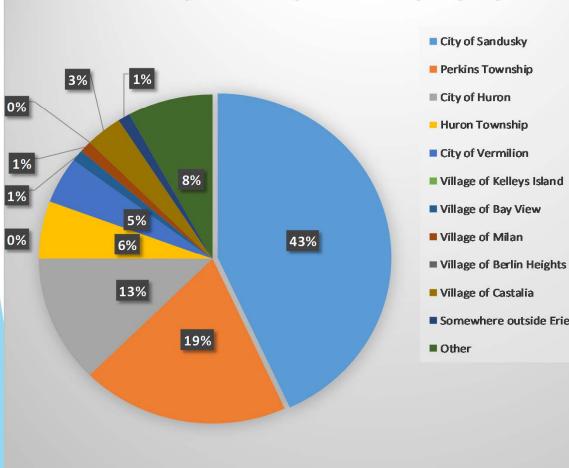









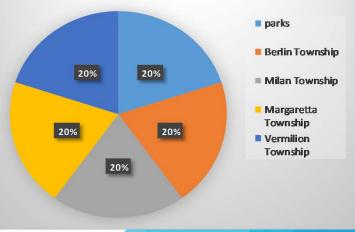


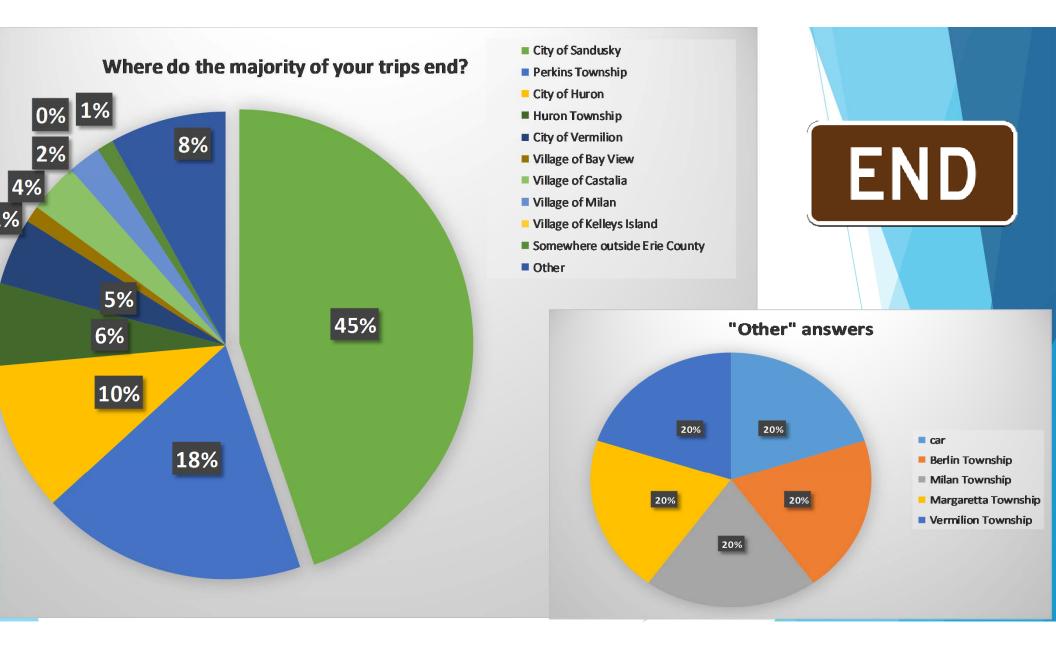


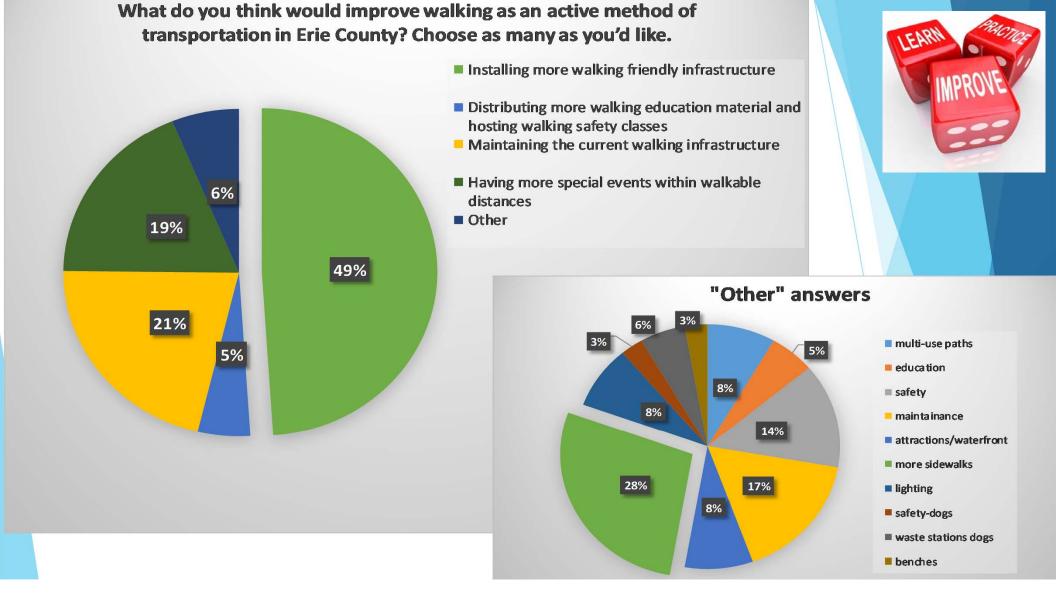
Where do you normally start the majority of your walks from?

- Somewhere outside Erie County







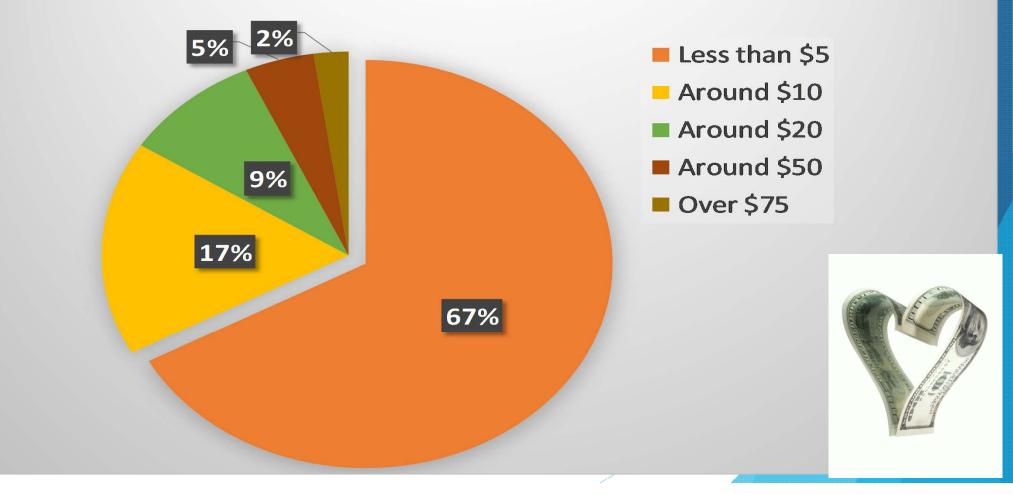


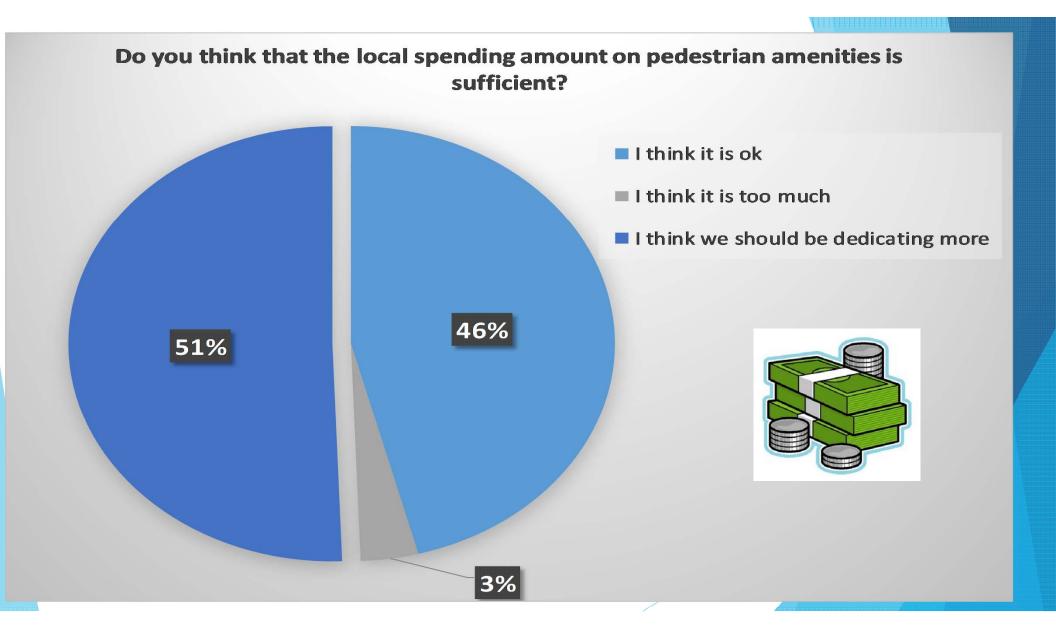
How important do you think it is to have nonmotorized transportation options in the community? Please pick a number with 0 being not important to 5 being very important?

4.06

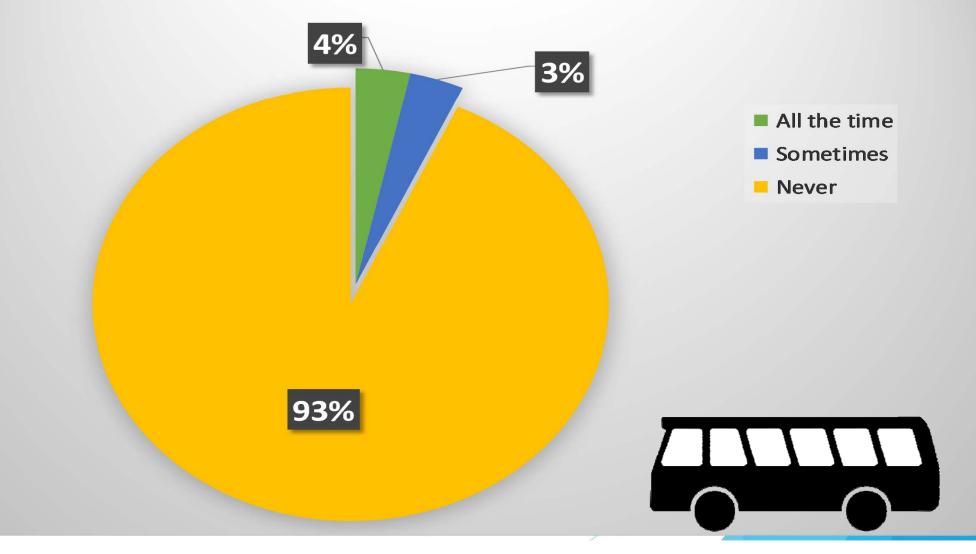
How much influence does a community's walking amenities factor into your vacation or travel decisions? Please choose a number with 0 being none and 5 being very influential.

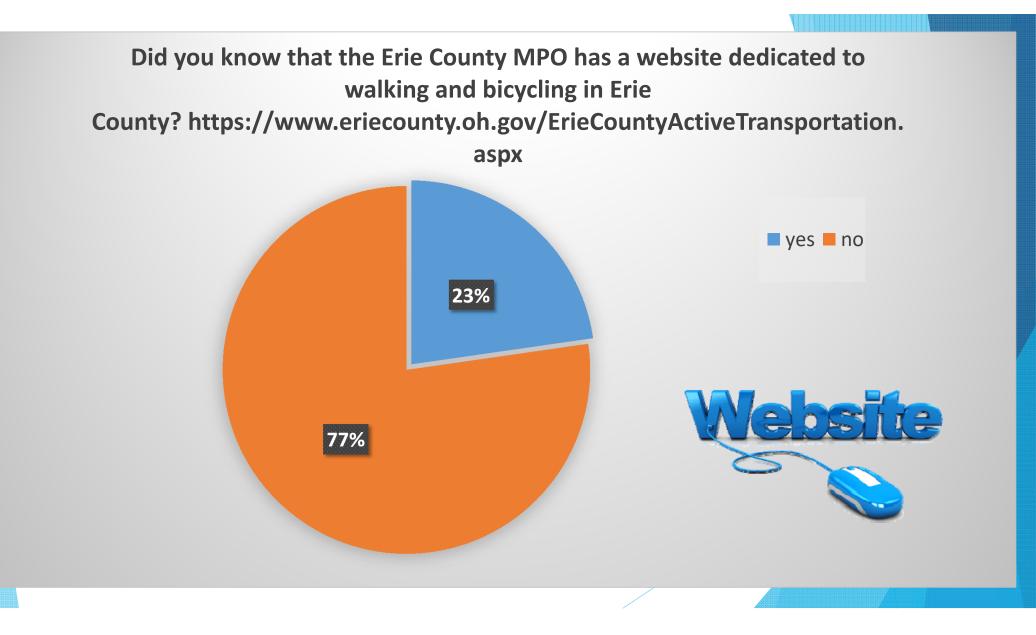
How much on average do you spend during the duration of a walking trip?





Do you ever use the Sandusky Transit System?






2013 vs. 2019 Survey Results

- Since staff performed a similar survey in 2013 for the bicycle and pedestrian plan update this data was reviewed for trends.
- There was a decrease in the amount of survey takers from 123 to 89.
- Survey takers reported walking daily in 2013 (22%) increased in 2019 (to 41%).
- Safety concerns were brought up more frequently in the 2013 surveys.
- Other responses were very similar in nature from 2013 to 2019.



Questions?

Contact: Erie County Regional Plannir 2900 Columbus Avenue Sandusky, OH 44870 Ph: 419.627.7793 or Planning@ErieCounty.OH.Gov





RESOLUTION NUMBER 2020-01 A RESOLUTION OF THE METROPOLITAN PLANNING ORGANIZATION POLICY COMMITTEE OF THE ERIE REGIONAL PLANNING COMMISSION APPROVING THE ERIE COUNTY BICYCLE AND PESTRIAN PLAN

WHEREAS, This Committee is the Metropolitan Planning Organization (MPO) for Erie County and the Lorain County portion of the City of Vermilion; and

WHEREAS, the MPO refers to a forum for cooperative transportation decision making for the metropolitan planning area; and

WHEREAS, The Erie Regional Planning in conjunction with local transportation providers and users in the Metropolitan Planning Organization (MPO) planning area which includes all of Erie County and a portion of Lorain County has prepared a Bicycle and Pedestrian Plan as part of the transportation planning process; and

WHEREAS, The Erie Regional Planning MPO has performed an extensive public involvement process consistent with the MPO Public Involvement Policy including public meetings, interviews with stakeholders, questioners sent to stakeholders, user surveys, surveys on the World Wide Web, committee meetings, and deliberation upon the Bicycle and Pedestrian Plan in regular committee meetings; and

WHEREAS, The Erie Regional Planning MPO has seriously considered the many comments received from individuals, organizations and committee membership in developing the recommendations of this plan; and

WHEREAS, the Bicycle and Pedestrian Plan has been submitted to and reviewed by the MPO Technical Advisory Committee and Policy Committee; and

WHEREAS, the Policy Committee has analyzed this request and found it to be consistent with the long range plans of the Erie Regional Planning Commission;

NOW THEREFORE BE IT RESOLVED:

- 1) That this Policy Committee hereby approves the Bicycle and Pedestrian Plan; and
- 2) That this Committee authorizes the MPO staff to take any and all actions that in their judgment are necessary to carry out the purposes of this Resolution and to provide copies of this Resolution to the appropriate agencies as evidence of action by the MPO.


Patrick Shenigo, 2020 Chairperson Metropolitan Planning Organization Policy Committee Erie Regional Planning Commission

January 23, 2020 Date



Steering Committee Meetings

Bicycle and Pedestrian Advisory Committee





December 2018

Agenda

- Minutes from 9.11.18
- Upcoming/Current Projects
- Submitted MPO projects SFY 2023
- Updates
- Discussion/Questions



Bicycle and Pedestrian Plan Update

- ERPC completed a Bicycle and Pedestrian Plan Update in 2014. It was suggested in the plan that it be updated every five years.
- Staff is working on updating the plan so that it is current.



- It is anticipated that the plan will be done by the end of 2019.
- The plan is useful as it has been used locally to obtain funding for projects and provides the Bicycle and Pedestrian Advisory Committee direction on focus areas.

Bicycle and Pedestrian Plan Update

Below is an estimated timeline to complete the plan-

- Review the regional profile section-suggestions/edits?
- Discuss existing facilities (January 2019) Local resources have already been requested
- Goals (March 2019)
- Recommendations/Public Meeting (June/July, 2019)
- Final Review/Edits (September/October 2019)



Introduction Review

Any comments or updates for the plan?Plans current? Steering member list?



Questions?

- Next meeting will be in January for the Bicycle and Pedestrian Plan Update as the Bicycle and Pedestrian Advisory Committee will be also serving as the steering committee for the plan.
- Discuss selection of the next meeting date and time: January 22nd, 23rd or 29th?



BICYCLE AND PEDESTRIAN STEERING AND PLAN UPDATE COMMITEE



Survey Results

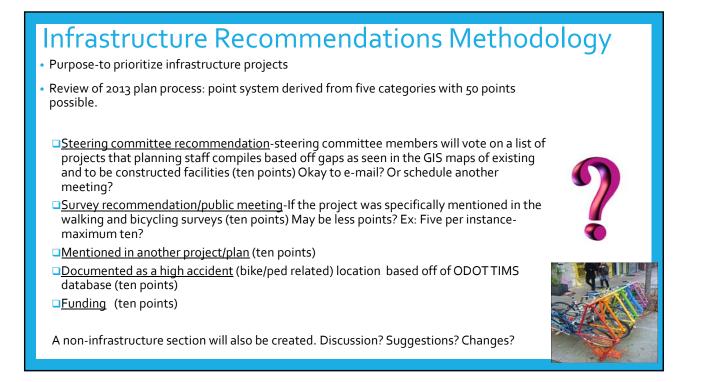
- Survey Results Presentation
- Takeaway? Discussion?



Public Meeting

- A public meeting will be scheduled in August to discuss what has been completed so far and presenting a preliminary listing of recommendations and a draft of what has been done.
- Meeting announcements will be circulated if you or your organization are interested in spreading the word. A summary of this meeting will be sent out to the committee.





Goals

- Review of 2013 goals performance measures report of the Bicycle and Pedestrian Plan Update
- Review of suggested 2019 goals
- Similar format to 2013 plan, but the information is updated to reflect current conditions
- Set-up in performance measures to comply with the federal transportation bill Fixing America's Transportation System Act (FAST)
- Discussion? Suggestions?



Regional Safety Plan

- ODOT Central Office approved funding for development of a plan and ERPC was assigned a task order consultants – WSP/Murphy Epson
- Currently the consultant is drafting scope and ERPC staff is working on compiling a stakeholder list
- The plan will identify specific strategies and actions to be implemented to reduce fatalities and serious injuries by emphasis area
- It will include a crash analysis, stakeholder meeting(s), action plan and plan finalization

US 6 Corridor Study

- A study of US 6 (from Rye Beach Road to the Sandusky Plaza) is currently underway. TranSystems in performing the work for the multi-jurisdictional project which is anticipated to be completed in CY 2019 (\$50k local and \$200k ODOT).
- A public meeting was held in the fall.
- The stakeholder group meet 5/23.
- Another meeting is anticipated to occur in early summer to reveal the recommendations. Once the meeting date is set, staff will send out an announcement for those wishing to attend.

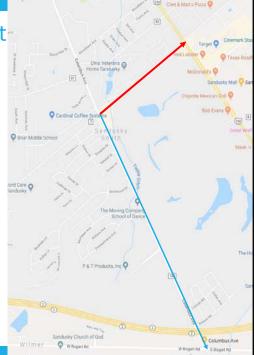


Safety

First

Columbus Avenue Intersection Project

- This project was split into two in order to expedite the project at the April Combined Policy and Technical Advisory Committee meeting.
- Project approved by MPO to resurface Strub Road and Columbus Avenue and install sidewalk along Strub Road from OVH entrance to US 250 MPO STP = \$1,016,000 MPO TA = \$176,000
- ODOT requested if they could incorporate Strub Road turn lane revisions into project so construction take place at one time
- The project has experienced significant delay due to Utility R/W issues associated with ODOT part of project
- Columbus Avenue Resurfacing (Perkins Ave to Bogart Road) Reestimated Total = \$948,480 / MPO STP = \$790,400 in CO/CE in SFY 2020
- Strub Road Resurfacing (Columbus Ave to US 250) & Sidewalk Installation MPO STP = \$225,600 in CO/CE in SFY 2021 MPO TA = \$176,000



Active Transportation Month Recap

- Active Transportation Month was held in May and hosted through the MPO (since 2012) in recognition of National Bike Month. Its purpose is to promote alternative forms of transportation (non-motorized).
- This year's activities included: display tables with informational packets, various presentations and a coloring contest. Find out more on our website: <u>https://www.eriecounty.oh.gov/ErieCountyA</u> <u>ctiveTransportation.aspx</u>
- Staff also did several presentations about various bicycle and pedestrian topics
- Perkins Township hosted a bicycle rodeo on 5/4. The Village of Milan will be hosted one as well on 6/10.

<complex-block><complex-block>

SR 113 Bicycle Lanes

- Staff has been working with Milan Township and ODOT D3 regarding implementing bicycle lanes along SR 113 from Edison High School to the Township Administration Building.
- An ODOT safety application was submitted and approved to cover the entire cost of \$566,500 to add the bicycle lanes consisting of a 4 ft. wide paved bicycle lane along both sides of SR 113 from Edison High School.
- Milan Township is also developing plans to install a paved path from the township administration building to Edison Park. Construction will occur in the summer of 2021.



Questions?

Next steps- Draft Chapter 4 (public outreach) and Chapter 6 (recommendations)

Recommendations will be discussed and a summary of the public involvement section of the plan will be drafted

Other Business?

Staff continues to work with Alliance Abroad on bicycle and pedestrian safety meetings

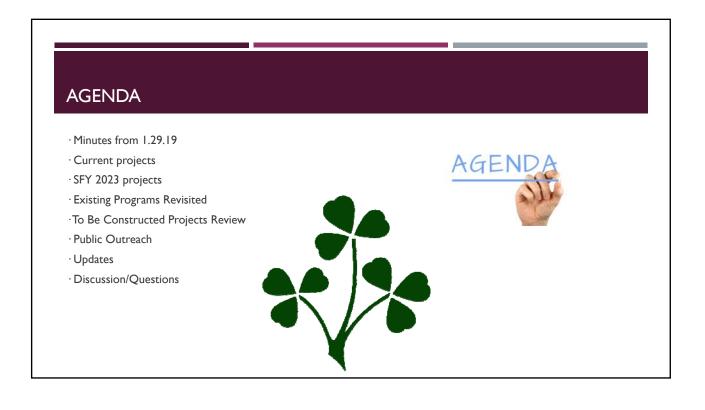
The next meeting is scheduled for The next meeting is scheduled for September 10th, 2019



BICYCLE AND PEDESTRIAN ADVISORY COMMITTEE/PLAN UPDATE

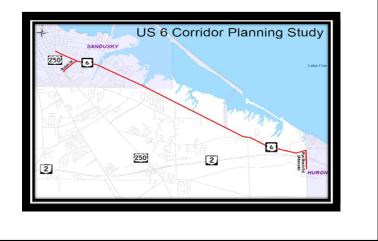
MARCH 12TH, 2019



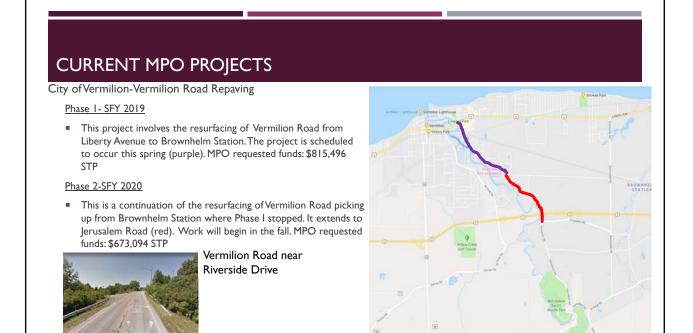


CURRENT MPO PROJECTS

- A study of US 6 (from Rye Beach Road to the Sandusky Plaza) is currently underway. TranSystems in performing the work for the multi-jurisdictional project which is anticipated to be completed in CY 2019 (\$50k local and \$200k ODOT).
- A public meeting was held in the fall. Another meeting is anticipated to occur in the spring to reveal the recommendations. Once the spring meeting date is set, staff will send out an announcement for those wishing to attend.



		ULE 2019-2022		
	Project Sponsor	Project Location	Project Description	MPO Approved Funds
SFY 2019	City of Vermilion	Vermilion Road	Phase 1 - Resurfacing	\$815,496 Surface Transportation Funds
	Erie County Engineer	Perkins Avenue (Remington - US 6)	Resurfacing	\$631,035 Surface Transportation Funds
SFY 2020	Erie County Engineer	Columbus Avenue/Strub Road	Resurfacing, Installation of sidewalks along Strub Road from OVH to US 250	\$1,016,000 Surface Transportation Funds \$176,000 Transportation Alternative Funds
	City of Vermilion	Vermilion Road	Phase 2 - Resrufacing	\$673,094 Surface Transportation Funds
	City of Huron	Berlin Road/US 6	Intersection Improvements	\$350,000 Surface Transportation Funds
	City of Huron	US 6 Bridge over Huron River	Parapet and Handrail Painting	\$90,000 Transportation Alternative Funds
	City of Sandusky	Meigs Street	Reconstruction and Multi-use Path Preliminary Engineering	\$94,197 Surface Transportation Funds
SFY 2021	Perkins Township	East Strub Road (US 250-Perkins) & Perkins Ave. (Strub-Peterson Lane)	Install Sidewalks (Design, Utilities, Right of Way)	\$91,360 Transportation Alternative Funds
	City of Huron	US 6 @ Main Street US 6 @ Center Street	Intersection Modifications	\$500,000 Surface Transportation Funds
			Reconstruction and Multi-use	\$941,974



CURRENT MPO PROJECTS

City of Huron-Intersection (Berlin Road/US 6) and US 6 Bridge Enhancements

- The US 6/Berlin Road project involves intersection improvements including realignment. MPO Requested Funds: \$350,000 STP
- The US 6 Bridge project involves painting of the bridge's parapet and handrail. MPO Requested Funds: \$90,000 TA

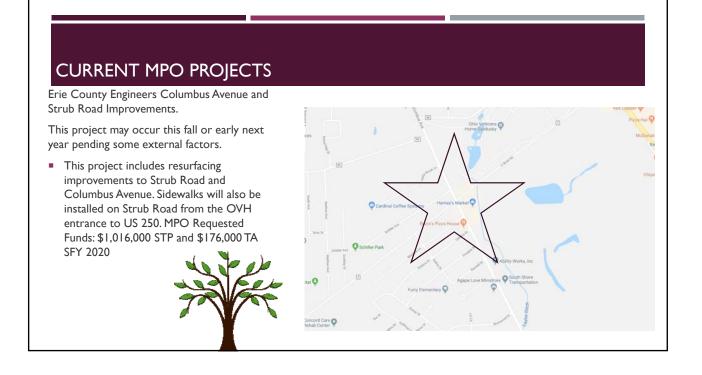
These two projects will be done jointly this fall. Both are considered SFY 2020 projects.

US 6 Bridge





Intersection of US 6 and Berlin Road



CURRENT MPO PROJECTS

City of Sandusky-Meigs Street

 This project includes the funding of engineering costs involved with the reconstruction of a multi-use path and reconstruction of Meigs Street between E. Water Street and E. Washington Street. Requested MPO Funding: \$94,197 STP for SFY 2020



Meigs Street looking north

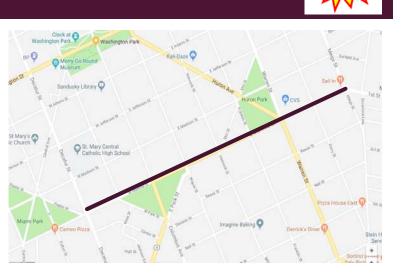


SFY 2023 PROJECTS

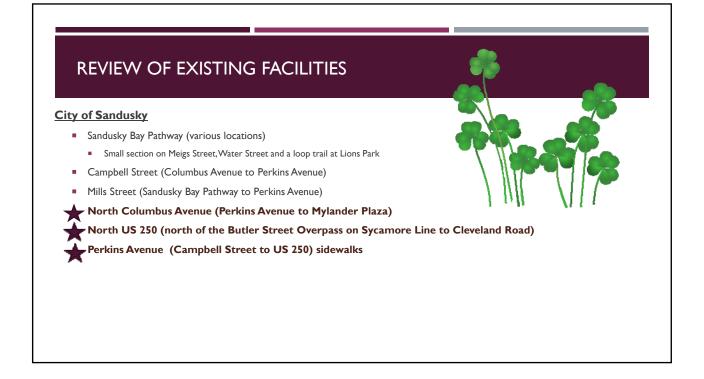
City of Sandusky-Meigs Street

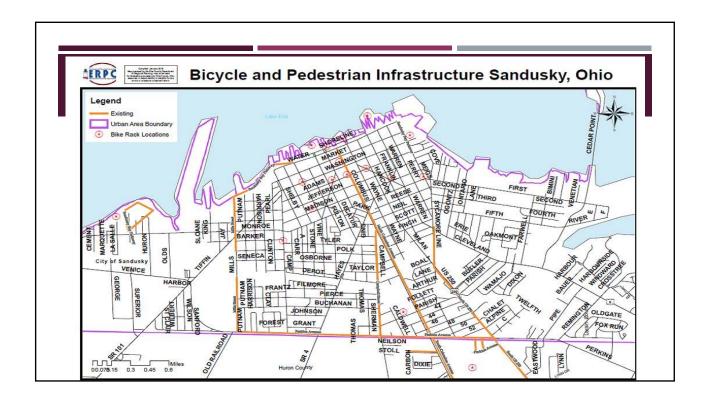
 This projects involves the reconstruction of Meigs Street from Monroe Street to Decatur Street. Requested MPO Funds: \$759, 427 STP SFY 2023











REVIEW OF EXISTING FACILITIES

Perkins Township

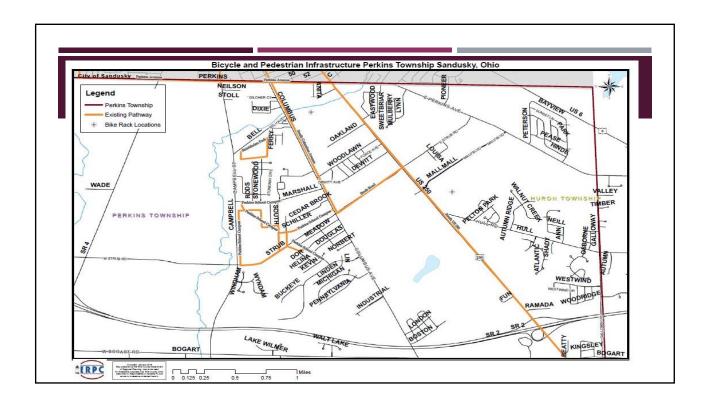
Strickfaden Park (multiple paths)

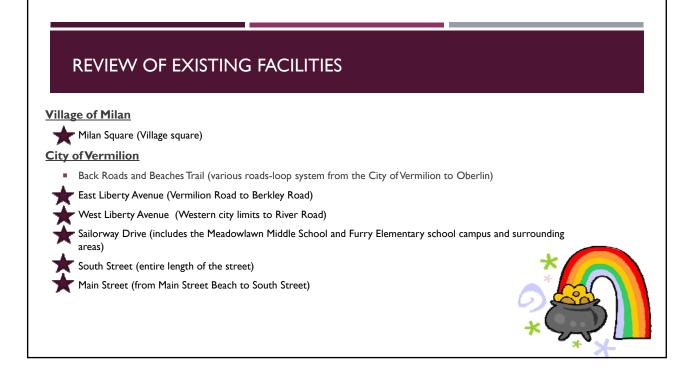
Perkins School Campus (includes the school campus at Meadowlawn, Furry and near by sidewalks)

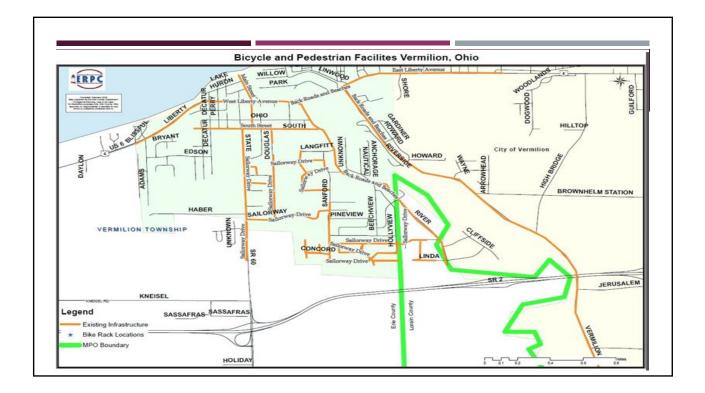
South Columbus Avenue (from Perkins Avenue to Strub Road)

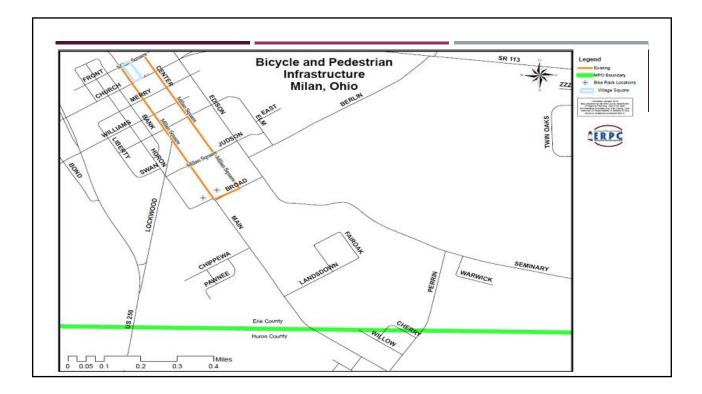
South US 250 (Perkins Avenue to Bogart Road)

Strub Road (Columbus Avenue to OVH)







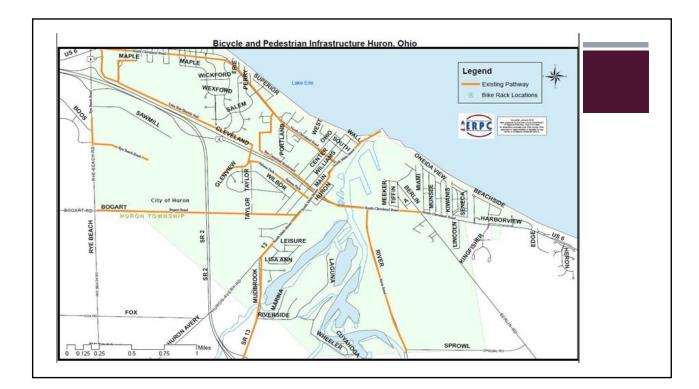


REVIEW OF EXISTING FACILITIES

City of Huron

- Lake Erie Electric Rail Trail (Cleveland Road to the Huron High School Campus)
- US 6/South Cleveland Road (River Road to Berlin Road)
- US 6/North Cleveland Road (Lake Erie Parkway to Main Street)
- Bogart Road (Rye Beach Road to Perkins Township)
- Huron River Path (off River Road from Dupont Marsh State Nature Preserve to Franklin Flats)
- Rye Beach Road (south of the US 6/Rye Beach Road interchange to the Industrial Park)
- Jim Campbell Boulevard (Main Street to Cleveland Road)
- North Main Street (Lake front to US 6)
- South Main Street (US 6 to Thunderbird Golf Course)
- Fabens Park (Fabens Park parking lot, down Adams Street ending at Main Street)
- River Road (Cleveland Road to Sprowl Road)





UNDERWAY PROGRAMS AND STUDIES

-US 6 Corridor Study

The study is currently underway and will completed in 2019. It spans from Sycamore Line in Sandusky to Rye Beach Road in Huron. It also includes the Butler Street Ramp and a portion of Rye Beach Road.

-Complete Streets Policy (MPO)

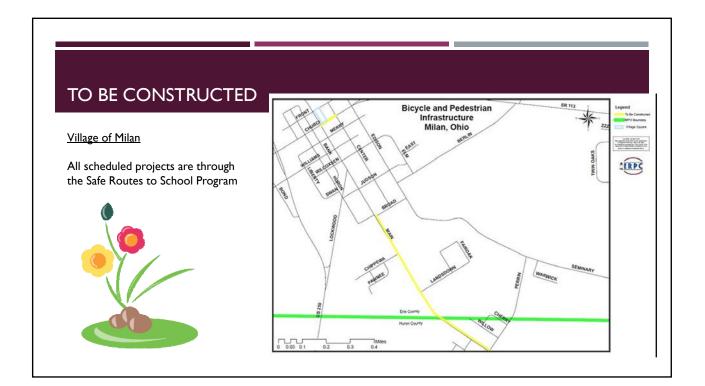
This policy is to be completed after the MPO project scoring sheets are updated.



UPCOMING PROGRAMS

Safe Routes to School Program-Ohio Department of Transportation

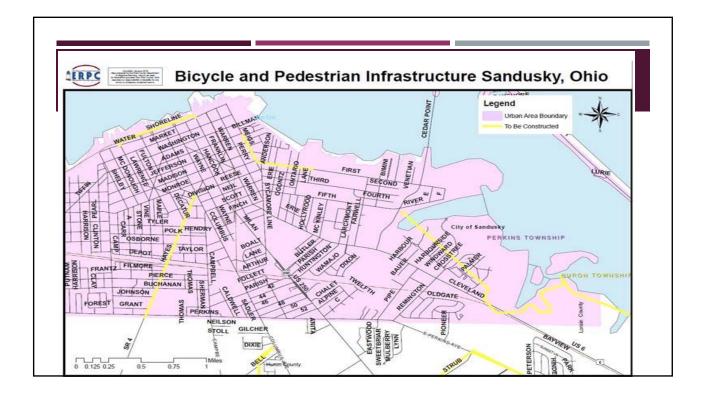
- <u>City of Vermilion</u>-Sidewalks near Sailorway Drive
- Perkins Township-Programs "Girls in Gear", "Bike Rodeo" and "Walk to School"
- Sidewalks on Perkins Avenue from Strub Road to Peterson Lane
- <u>City of Huron</u>- Separated multi-use path along Cleveland Road from First Street to Lake Erie Parkway and sidewalk repairs from First to Ohio Street as needed
- <u>City of Sandusky</u>- installing bicycle racks, school flashers, ADA compliant curb ramps, stop bars and cross walks at multiple locations near the school along with sidewalk replacements at various locations in the city
- <u>Village of Milan</u>- Installation of sidewalks and flashing beacons near the school campus off of Main Street and near the village square



TO BE CONSTRUCTED

City of Sandusky

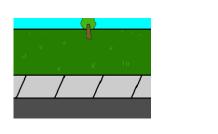
- Meigs Street-Multi-use pathway (Adams Street to Ontario Street)
- Shoreline Drive-Extension of the Bay Pathway (Franklin Street to Lawrence Street)
- Hayes Avenue/SR 4-Pedestrian improvements (Perkins Avenue to Columbus Avenue)
- Monroe Street-Pedestrian improvements (Decatur Street to Meigs Street)
- Landings Park-Multi-use off road trail (near the old airport and Sports Force Park site)

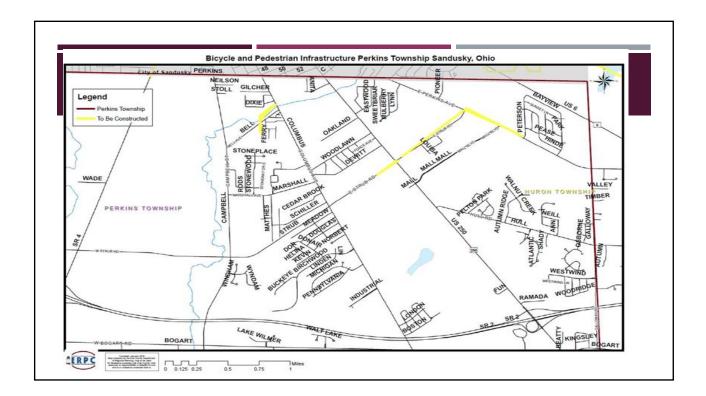


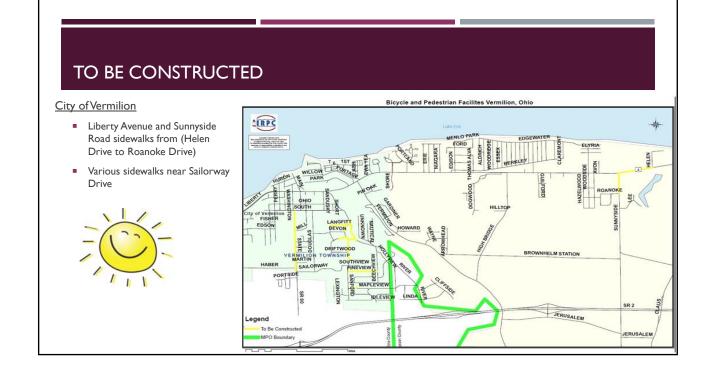
TO BE CONSTRUCTED

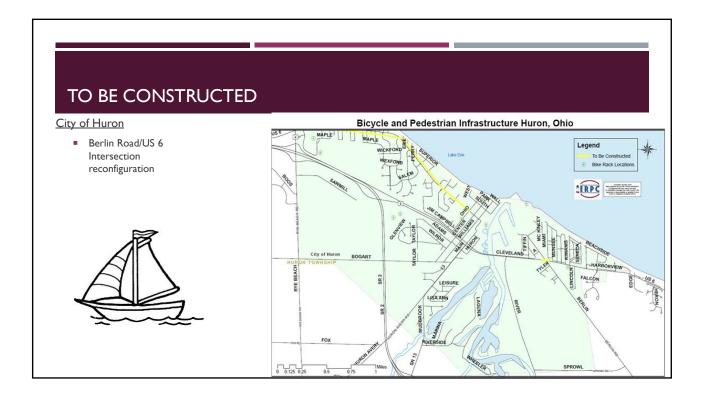
Perkins Township

- Sidewalks on Strub Road (from US 250 to Perkins Avenue)
- Access Trail off Columbus Avenue (leading to Strickfaden Park along Pipe Creek)









PUBLIC OUTREACH

- Staff plans to use Survey Planet online since there is unlimited questions and no fees.
- Hard copies will also be printed and made available.
- The survey will be e-mailed out for review by the end of the month.
- It is anticipated that the survey will be open for the entire month of April.
- There will be two different surveys, one for pedestrians and the other for bicyclist.
- Any agencies willing to distribute or electronically post?

QUESTIONS

- Safety Presentations with Alliance Abroad (resume/dates are TBD)
- Active Transportation Month-May
- Next meeting scheduled for June 11th
- Public Outreach/Proposed Projects







Agenda

- 12.11.18 Minutes
- Existing programs review, Discussion
- Existing infrastructure review, Discussion
- Next steps
- Other business



Existing programs

- ERPC Activities
 - Active Transportation Month
 - Bicycle and Pedestrian Advisory Committee
 - Educational materials and presentations
 - Website, social media and newsletters
 - Bicycle and Pedestrian counts, safety studies
 - Complete Streets Policy support
 - US 6 Planning Study (regional effort)



ERPC Events:

Grant: Bicycle Rodeo, educational material 2016 Other Grants: Bicycle helmets, safety vests Workshops and Trainings

Erie Regional Planning Commission

Aetropolitan Planning Organization

Existing programs (cont'd)

- Safe Routes to School Program: This is run by ODOT. Local jurisdiction's that have been awarded funding through this program include:
 - City of Vermilion -City of Sandusky
 - Perkins Township Village of Milan

There are areas of focus including:

- Engineering Creating operational and physical improvements to the infrastructure within two miles of schools which
 include children in grades K-8, improvements will reduce speeds and potential conflicts with motor vehicle traffic, and
 establish safer and fully accessible crossings, walkways, trails and bikeways.
- Education Teaching children and care givers about transportation choices, instructing them in lifelong bicycling and walking safety skills, and launching driver safety campaigns.
- Enforcement Partnering with local law enforcement to ensure traffic laws are enforced in the vicinity of schools (this
 includes enforcement of speeds, yielding to pedestrians in crossings, and proper walking and bicycling behaviors), and
 initiating community enforcement such as crossing guard programs.
- Encouragement Using events and activities to promote walking and bicycling.
- Evaluation Monitoring and documenting outcomes and trends through the collection of data, including the collection of data before and after the intervention(s).
- "Walk it Out" and "Go Take a Hike" programs focus on encouraging physical activity. The programs are a joint effort between the Erie Metro Parks, Friends of Erie Metro Parks and the Erie County Health Department.


Discussion

Are there any gaps or needs in programming that need addressed locally?

- Bicycle safety?
- Other recommendations?

Next steps

- Schedule meetings with local jurisdictions to discuss their projects that are underway and/or planned.
 - I will be scheduling short meetings in February with each jurisdiction/agency to ensure that everyone's infrastructure is reflective of what is happening.



Existing infrastructure

- County-wide sidewalk inventory, 2013
- City of Sandusky
 - Sandusky Bay Pathway (various locations) On-road, off road infrastructure
 - Campbell Street (Columbus Avenue to railroad tracks) Sidewalks and pedestrian friendly upgrades
 - Mills Street (Railroad tracks to Perkins Avenue) Sidewalks
 - Sandusky Transit System
 - Vogontz Bicycle Share

Perkins Township

- US 250 (Sycamore Line in Sandusky to Bogart Road in Perkins Township) Sidewalks, pedestrian friendly upgrades
- Perkins Avenue (Remington Avenue to US 6) Paved road, gravel shoulder
- Columbus Avenue (Strub Road to Mylander Plaza in downtown Sandusky) Sidewalks, some pedestrian friendly upgrades
- Strub Road (Campbell Street to Perkins Avenue) Sidewalks, some pedestrian friendly upgrades
- Strickfaden Park (multiple paths) Paved paths

Existing infrastructure

Village of Kelleys Island

-Caddy Shack Bicycle Rentals

- Village of Milan
 - Milan Towpath (north of the Village square along the Huron River) Gravel path
- City of Vermilion
 - Back Roads and Beaches Trail (various roadsloop system from the City of Vermilion to Oberlin) Signed on road bicycle path
 - Liberty Avenue/US 6 (City limits) Sidewalks, pedestrian friendly upgrades
 - State Street/SR 60 (Wine to South Street) Sidewalks, pedestrian friendly upgrades
 - Bicycle Bill's Bicycle Rental

City of Huron
 -Lake Erie Electric Rail Trail (Near the
 Huron Business Park and high school

-US 6/Cleveland Road (Rye Beach Road and Main Street) Marked on road bicycle path

campus) Paved multi-use path

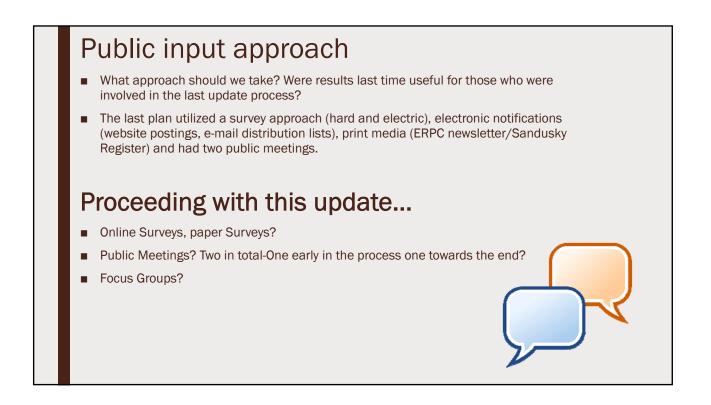
-Bogart Road (Rye Beach Road to Perkins Township) Marked on road bicycle path

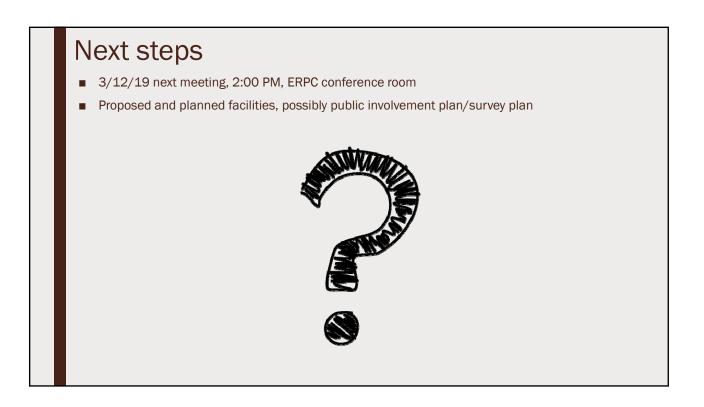
-Huron River Path (off River Road from Dupont Marsh State Nature Preserve to Franklin Flats) Off road gravel path

Existing infrastructure discussion

- Removal of Perkins Avenue, Milan Towpath ?
- Bicycle Rack Map location maps (add/updated to the plan)?
- STS locations that have bicycle carrying capability?







Bicycle and Pedestrian Steering and Plan Update Committee

September 10th, 2019





- Minutes from 6.11.19
- Bicycle and Pedestrian Plan Update
- Proposed Infrastructure and Routes
- + Next Steps
- <u>Current MPO Projects</u>
- Discussion/Questions



Proposed Infrastructure

Routes were created based off numerous factors including:

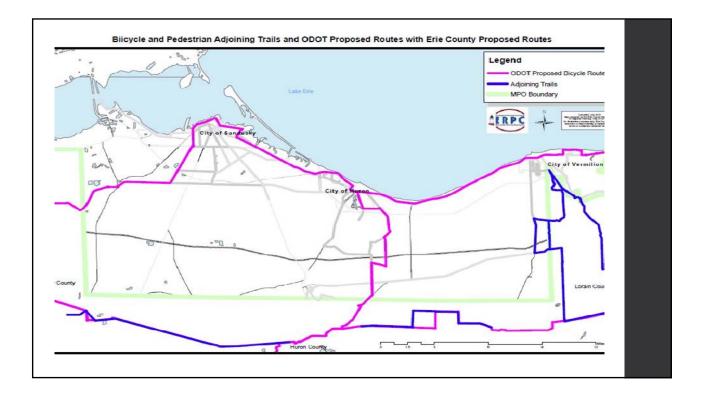
<u>Accident History</u>: Bicycle and pedestrian related crash data was pulled and reviewed from ODOT's GCAT database from the last five years for the MPO area. Staff mapped the accidents and tried to incorporate the routes when feasible.

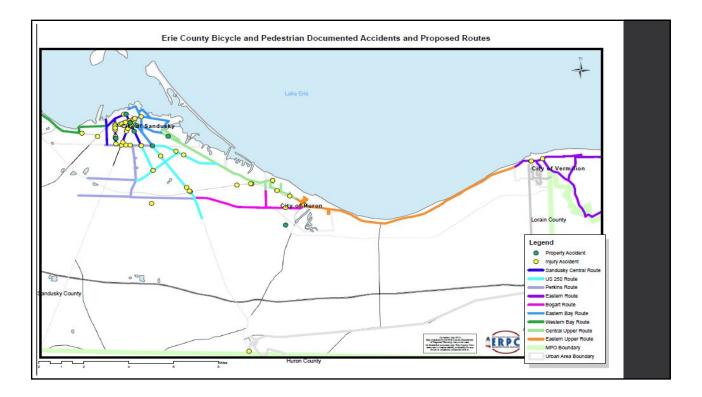
<u>Connection Potential</u>: Adjoining and proposed routes were examined to see if they would bridge gaps both locally and regionally. Example of regional efforts include utilizing the ODOT proposed bicycle routes, North Coast Inland Trail etc. Local gaps would include logically connecting the built infrastructure for example linking schools and neighborhoods.

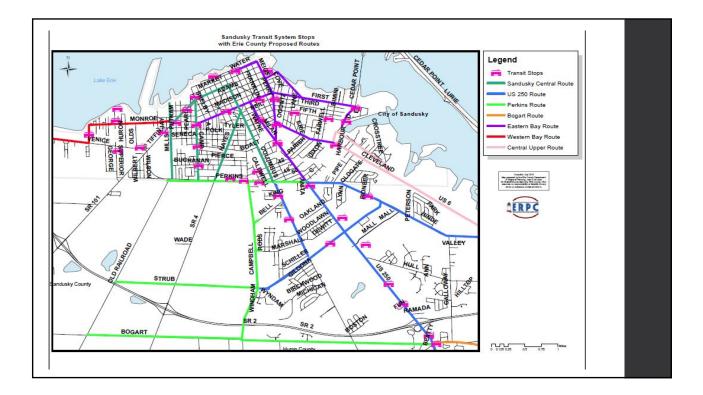
<u>**Preliminary Planning</u>**: Staff also examined if the proposed routes were already examined in another study at a planning level. Examples of other planning studies include Safe Routes to School Plans etc.</u>

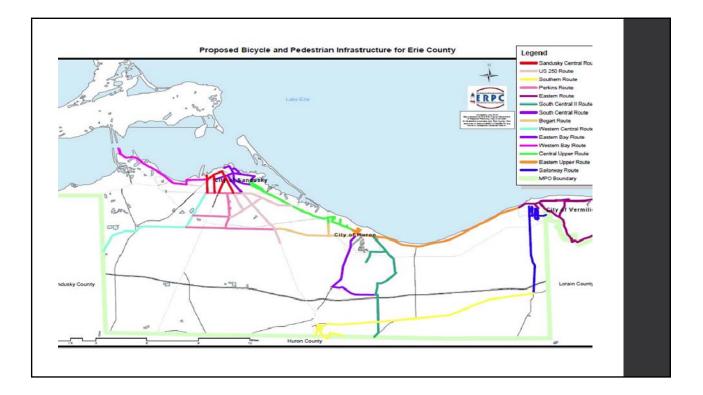
At this step routes are still flexible, so if you see something you think should be changed please let me know.

Plans Referenced	Erie County: 2040 Erie County Long Range Transportation	
Safe Routes to School Travel Plan Huron, 2013	Plan, 2015	
<u>City of Sandusky:</u>	Erie County Bicycle and Pedestrian Plan	
Safe Routes to School Travel Plan Sandusky, 2013	, ,	
City of Sandusky Bay Pathway Plan,2018	Erie County State Route 4 Planning Study,	
Perkins Township:	2015 and Safety Study, 2017	
Safe Routes to School Travel Plan Perkins Township, 2011	Erie County State Route 6 Corridor Study	
Vermilion:	Draft, 2019	
Safe Routes to School Travel Plan Vermilion, 2013	Ohio Department of Transportation:	
<u>Village of Milan:</u>	Bicycle and Pedestrian Program, 2018	
Safe Routes to School Travel Plan Edison Schools, 2017		









Route Removal

- Staff removed two paths from the initial proposed routes.
- $\cdot\,$ Upon further examination it was unclear if the routes were necessary beyond traversing the county.
- $\cdot\,$ The removed paths were the Kelleys Island and South Central Routes. Discussion?

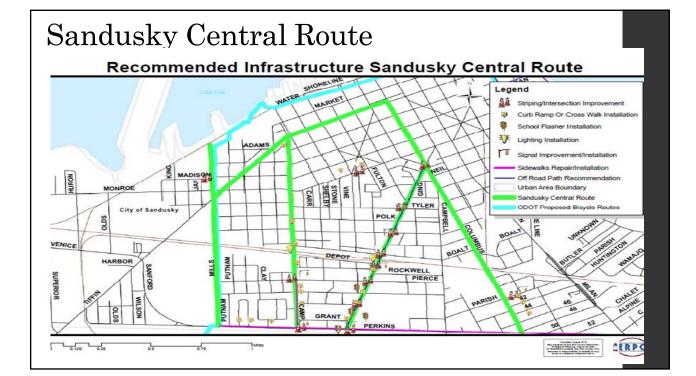
Total Routes

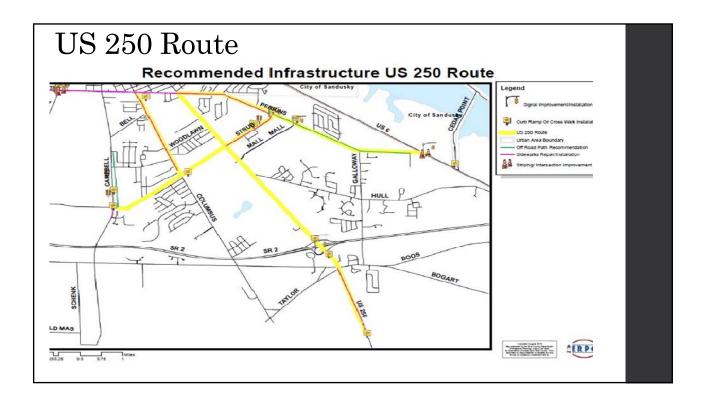
- In total, 14 routes spanning the county were created consisting of approximately 124.7 miles.
- The routes ranged from approximately five miles to 15 miles. They are listed both in the rural and urban areas.

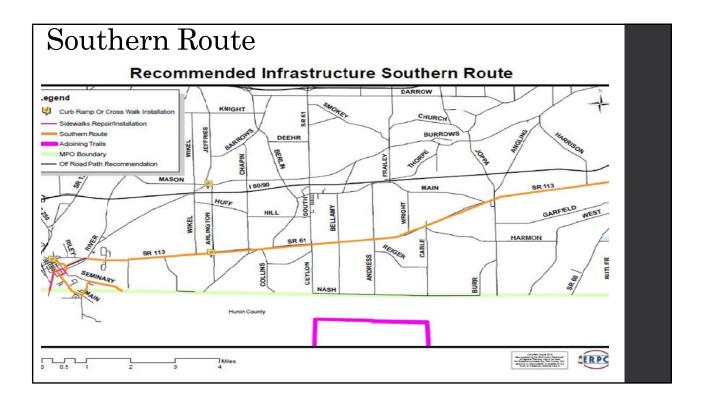
Infrastructure Recommendations included:

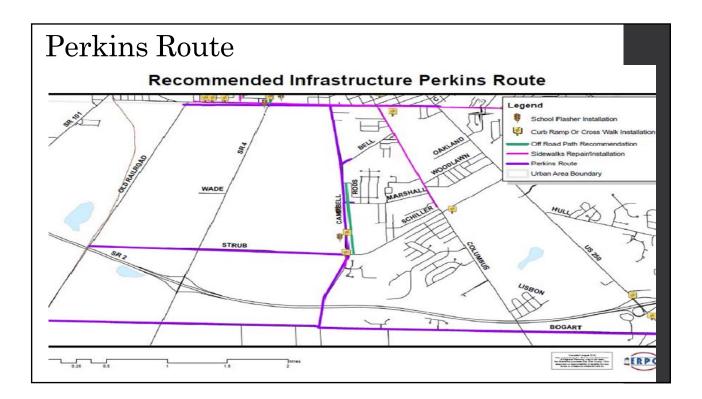
- \succ Off road/Multi-use paths
- Crosswalks/Curb Ramp Installation
- > Signal Modification/Installation
- > Pedestrian Warning Flashers
- > Sidewalk Installation/Repair
- > Roadway Intersection Modification/Roadway Striping
- > Signage Installation

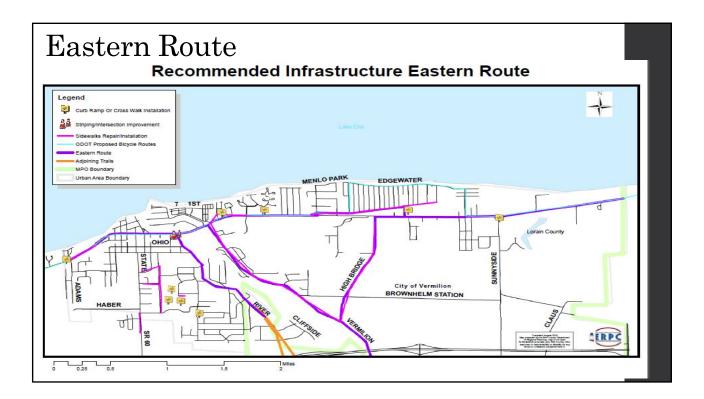
· Monetary estimates will be assigned and sent out by staff at a later date as well as priority levels.

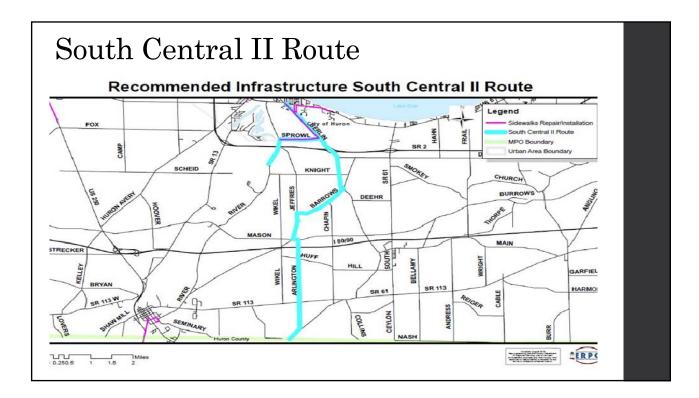


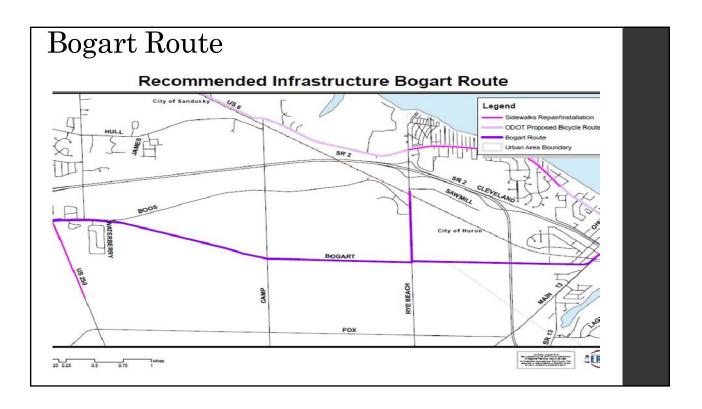


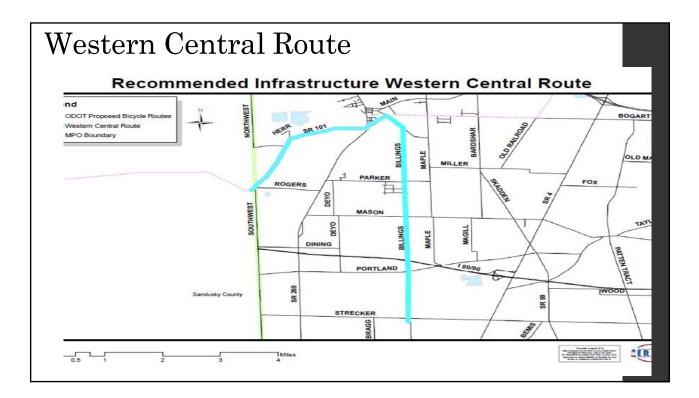


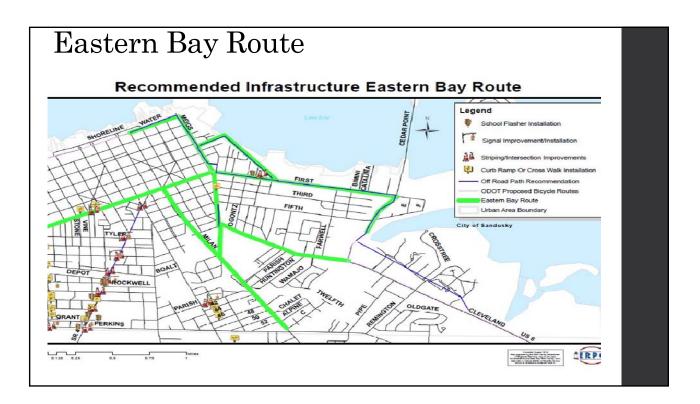


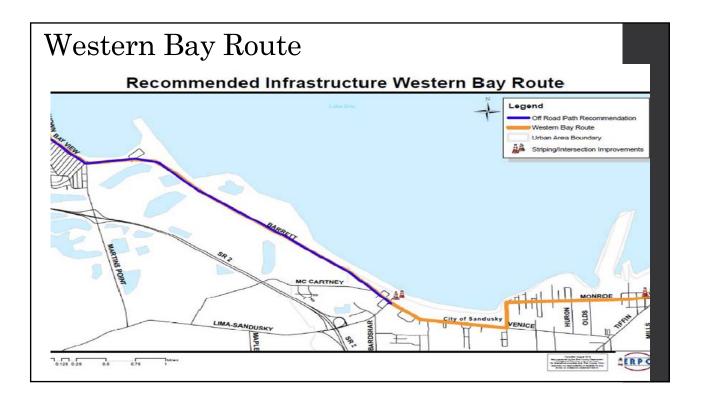


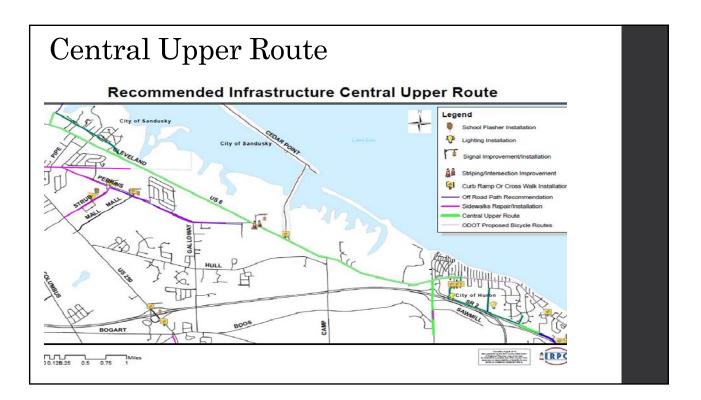


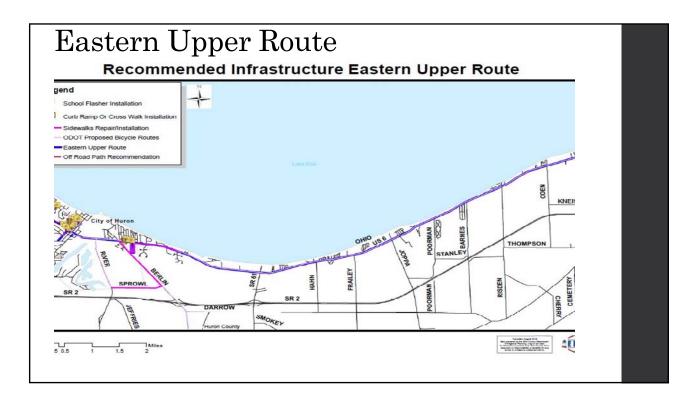


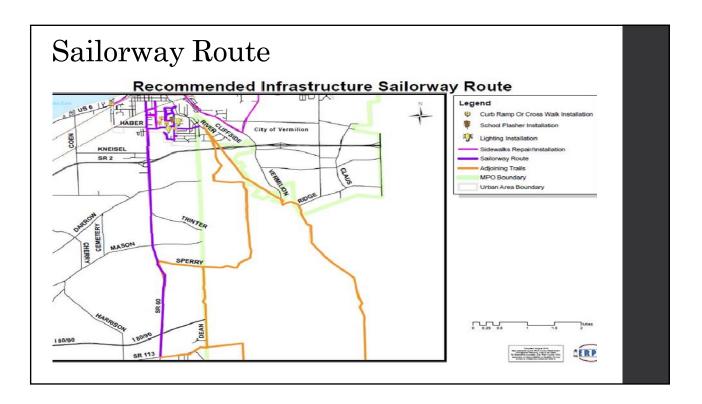












Where are we?

What is done?

- Introduction
- Existing, To be Constructed Infrastructure and Recommendations
- Goals

What still needs done?

- Cost Estimates/Timeline
- Implementation
- Public Outreach Text, Meeting (TBD,9/30?)
 - Additional text will be drafted and sent via e-mail for comments prior to the public meeting
- Appendices/Formatting
- Final Public Meeting/Committee Approval



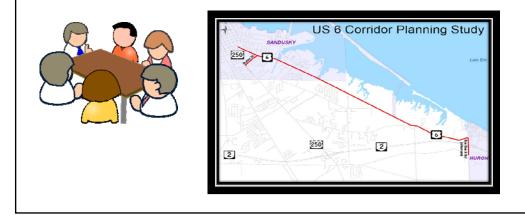
Regional Safety Plan

- ODOT Central Office approved funding for development of a plan and ERPC was assigned WSP/Murphy Epson.
- A stakeholder meeting was held earlier this summer to discuss the findings of the plan.
- Another workshop will be held later this year. Discussions will be focused on solutions related to the priority emphasis areas determined during the first workshop.
- Upon completion of this meeting, all input will be developed into an action plan. This document will prioritize the identified strategies, determine who is implementing/leading them, establish the timeframe for implementation, and resources needed.
- The action plan, as well as the results of the data analysis will be combined into a final plan for use by all transportation and safety stakeholders in the Erie MPO region to reduce fatalities and serious injuries.




US 6 Corridor Study

- A study of US 6 (from Rye Beach Road to the Sandusky Plaza) is currently underway. TranSystems in performing the work for the multi-jurisdictional project which is anticipated to be completed in CY 2019 (\$50k local and \$200k ODOT).
- A public meeting was held earlier in the year. It is anticipated that the final plan will be revealed before the years end.



Columbus Avenue/ Strub Road Intersection Project

- This project was split into two since the project has experienced significant delays due to Utility R/W issues associated with ODOT part of project.
- The Columbus Avenue portion of this project is almost completed.
- The Strub Road (US 250 to Perkins Avenue) portion of the project is scheduled to be done by CY 2020.



Vermilion Road Phase 2/ Meigs Street PE


- Vermilion Road is being repaved from Brownhelm Station to the county line which is anticipated to be completed in CY 2020. The MPO has committed \$673,094 in STP funds. The northern portion of the road was completed earlier in SFY 2019.
- Meigs Street is set to be reconstructed and a multi-use path created in SFY 2021. The MPO awarded \$94,197 in STP funds for engineering in anticipation of the project.

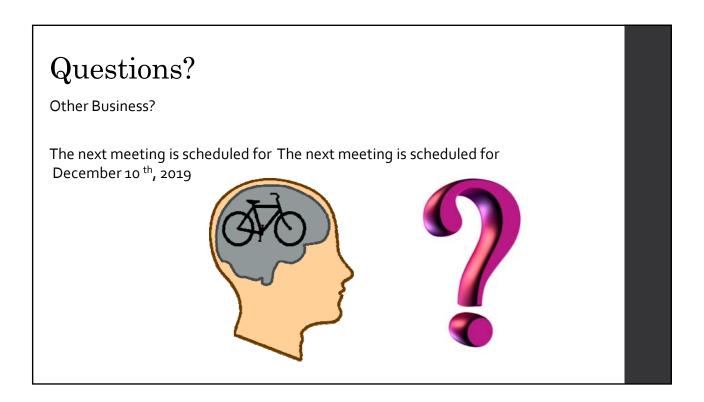


Intersection of Berlin Road and US 6 and the Huron Bridge

These two projects will be done jointly in early 2020 to minimize construction. The US 6/Berlin Road project involves intersection improvements including realignment. MPO Requested Funds: \$350,000 STP

The US 6 Bridge project involves painting of the bridge's parapet and handrail. MPO Requested Funds: \$90,000 TA





BICYCLE AND PEDESTRIAN STEERING AND PLAN UPDATE COMMITTEE

January 7th, 2020







BICYCLE AND PEDESTRIAN PLAN UPDATE



PUBLIC MEETING COMMENTS

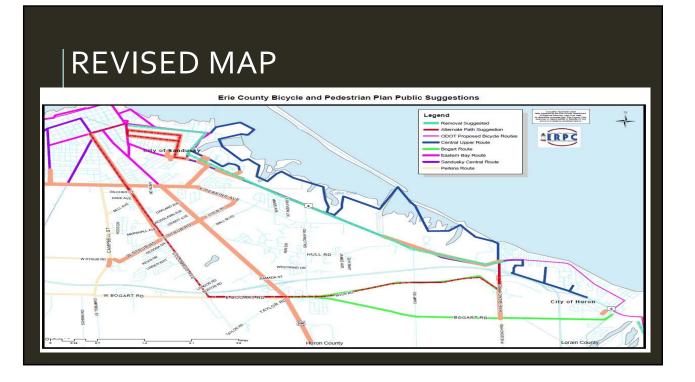


A second public meeting was held on December 2nd

- At the meeting staff presented a summary of the draft Bicycle and Pedestrian Update Plan
- The plan was available for review and comment from 12/2 to 12/30

Comments received were as follows:

- In regards to Rye Beach Road in Huron-sidewalks need to be added from Bogart Road over the overpass. With the industrial park, campus and Mucci Farms development at Bogart and Rye Beach Roads there has been an influx of pedestrians in the area.
- In regards to Pipe Street in Sandusky, there needs to be sidewalks added to the street and it needs to be converted to a one-way. Drivers use the street as a cut through and speed.



COSTS AND IMPACTS

Added sidewalks would impact the Bogart and Central Upper Routes. Sidewalks on Pipe Street had already been factored into the draft plan.

- •Bogart Route-Sidewalks on Rye Beach Road, span 8,000 ft. estimated cost: \$281,920
- •Central Upper Route-Sidewalks on US 6 , span 20,000 ft. estimated cost: \$704,800



Discussion and Recommendation

Any additional comments or changes?

Motion to recommend the 2020 Bicycle and Pedestrian Plan Update to the MPO Technical Advisory/Policy Committees?

- The Policy Committee will have to approve a Resolution of Support to formalize the plan.
- There is a meeting scheduled for 1/23.
- The plan will be considered current through 2025.




REGIONAL SAFETY PLAN

ODOT Central Office approved funding for development of a plan and ERPC was assigned WSP/Murphy Epson. A draft of the plan has been completed is available online or by request.

https://www.eriecounty.oh.gov/Downloads/Erie% 20 Region%20 Local%20 Road%20 Safety%20 Plan. 20 f

Comments will be accepted through 1/13



Erie Regional Planning Commission Road Safety Plan

December 2019

			2VLZ
	Statewide	Countywide	
Roadway Departure	37.60%	47.5%	47.5%
Young Driver	36.90%	35.2%	35.5%
Intersection	36.70%	32.0%	34.4% 🛆
Speed-Related	24.00%	21.0%	19.6%
Unrestrained Occupants	18.90%	21.0%	24.3%
Older Driver	18.40%	18.0%	16.2%
Alcohol-Related	16.50%	20.1%	26.8%
Rear End	12.40%	14.8%	10.3%
Motorcycle	10.90%	17.7%	19.6%
Drug-Related	8.10%	7.3%	9.5%
Pedestrian	6.60%	4.9%	7.5%
Distracted Driver	6.40%	5.1%	4.2%
Railroad Crossing	0.30%	0.3%	0.6%
Bicycle	2.00%	2.0%	3.6%

For the Erie region, crash data for the nine-year period between January 2009 and December 2017 were analyzed to assess the most frequent emphasis areas that contribute to crashes. The emphasis areas for further analysis were identified based on the results of the crash analysis, stakeholder input, feasibility to address the problem in the region and alignment or relationship to the Ohio SHSP. The emphasis areas listed below were prioritized for focused implementation efforts for the Erie region.

Emphasis Areas

1. Intersections

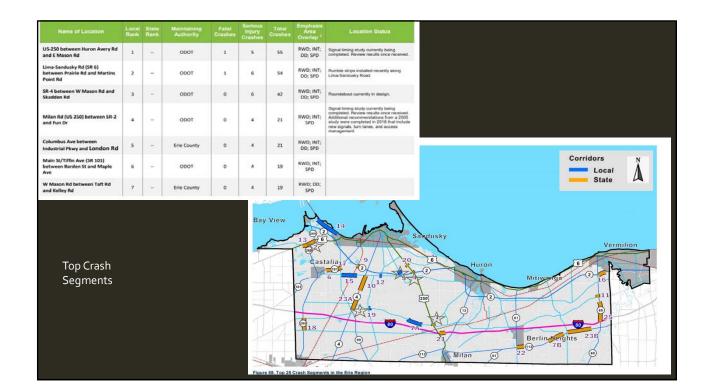
2. Roadway Departures 3. Distracted Driving

4. Speeding

Name of Location	Local Rank	State Rank	Maintaining Authority	Fatal Crashes	Serious Injury Crashes	Total Crashes	Emphasis Area Overlap ¹	Location Status		
W Mason Rd & US-250	1	182	Erie County; ODOT	1	6	37	RWD; INT; DD; SPD	Signal Timing Study completed in 2017, red and yellow clearance intervals were increased. Recommend reviewing crashes before and after implementation		
OH-61 & Ceylon Rd	2	-	ODOT	1	4	27	RWD; INT; DD	Intersection converted to all-way stop with flashers. Recommend reviewing crashes before and after implementation.		
W Mason Rd & Kelley Rd	3	-	Erie County; Milan Township	1	5	54	RWD; INT; SPD	Proximity to Mason Road and US 250 creates challenges. Career Center west of the intersection is a major traffc generator.		
Milan Rd (US 250) & OH-2 Off- Ramp	4	411	ODOT	0	4	24	RWD; INT; DD; SPD	Signal timing study currently being completed. Review results once received. Additional recommendations from a 2005 study were completed in 2018 that include new signals, turn lanes, and access management.		
SR-4 & Skadden	5	78	ODOT; Erie County	o	4	58	RWD; INT; DD; SPD	Roundabout alternative currently in design process.	Intersections O Local O State	N
Lakeshore Ave & Butler Street / Milan Rd (US 250)	6	~	Sandusky	0	3	33	RWD; INT; SPD	Analysis of Butler Street is included in the US 6 Corridor Study		1
E Mason Rd & SR-60	7		ODOT	1	2	20	RWD; INT			

Top Crash Intersections





US 6 CORRIDOR STUDY

A study of US 6 (from Rye Beach Road to the Sandusky Plaza) is completed. TranSystems performed the work for the multi-jurisdictional project totaling \$50k local and \$200k ODOT. The study area extended from Sandusky Plaza to Rye Beach Road. The following slides discussion the final recommendations that were made.



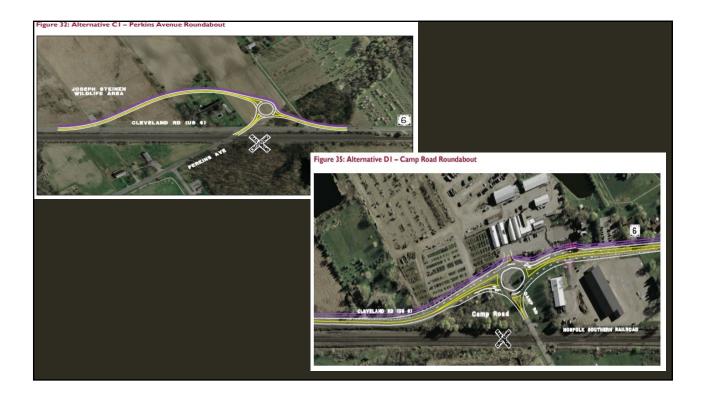
Alternative	Description	Construction Costs (in 2024 dollars)	ROW/Utility Costs	Society Safety Benefit
Α	Signal modernization, removal of unwarranted signals, pavement restriping, removal of reversible lane, and add EB right turn lane on US 6 at Remington Avenue intersection in the City of Sandusky.	\$1,530,000	\$145,000	N/A
A1	Butler Street remains open with a signal upgrade (includes total pavement replacement).	\$2,940,000	\$0	N/A
A2	Butler Street closed with a cul-de-sac and signal removed.	\$90,000	\$5,000	\$1,360,000
B1	Construction of modern roundabout at Cedar Point Drive intersection (eastern alignment).	\$1,400,000	\$510,000	\$863,500
B2	Construction of modern roundabout at Cedar Point Drive intersection (western alignment).	\$1,380,000	\$535,000	\$863,500
C1	Construction of modern roundabout at Perkins Avenue intersection.	\$2,290,000	\$250,000	\$917,000
C2	Perkins Avenue at-grade intersection realignment.	\$4,390,000	\$360,000	\$157,800
C3	Perkins Avenue grade separation over railroad tracks.	\$12,700,000	\$960,000	\$157,800
D1	Construction of modern roundabout at Camp Road intersection.	\$2,920,000	\$130,000	\$3,020,100
D2	Widen US 6 at Camp Road intersection, add EB and WB left turn lanes and EB right turn lane on US 6 (maintain existing stop control on Camp Road).	\$1,950,000	\$720,000	\$987,300
E	Widen US 6 between Camp Road and Rye Beach Road, add center turn lane throughout and add WB right turn lane at Sawmill Creek Drive.	\$2,390,000	\$160,000	\$1,606,400
F1	Construction of modern roundabouts along Rye Beach Road at US 6 intersection and SR 2 interchange (EB and WB ramps).	\$4,030,000	\$380,000	\$1,234,400
F2	Signal upgrades and pavement restriping along Rye Beach Road from US 6 to Sawmill Parkway.	\$990,000	\$0	N/A
 Alte Alte 	tives recommended to be carried forward to the ernative A – Signal and roadway improvements in o Alternative A2 – Butler Street closure (final o ernative B1 – Cedar Point Drive roundabout (east ernative C1 – Perkins Avenue roundabout	the City of Sandu decision to be made	sky	nendations

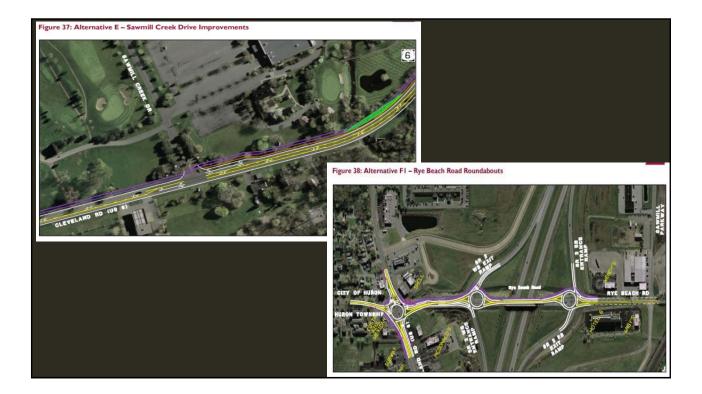
- Alternative D1 Camp Road roundabout
 Alternative E Sawmill Creek Drive improvements and US 6 widening
 Alternative FI Rye Beach Road roundabouts

Other Alternatives and Planning Level Cost Estimates

Description	Construction Costs (in 2024 dollars)	ROW/Utility Costs	Society Safety Benefit
Multi-use path along the north side of US 6 from E. Shoreway Drive to Rye Beach Road.	\$1,090,000	\$160,000	N/A
Modal connection along the north side of US 6 from Cedar Point Drive to E. Shoreway Drive in the City of Sandusky (bike path or sidewalk to be determined).	\$645,000	\$5,000	N/A
Complete select sidewalk connections along US 6 in the City of Sandusky.	\$365,000	\$80,000	N/A
Multimodal connection along the east side of Rye Beach Road in the City of Huron (bike path or sidewalk to be determined).	\$ <mark>85</mark> ,000	\$5,000	N/A







MPO PROJECT UPDATES



VERMILION ROAD PHASE 2, SUNNYSIDE ROAD AND MEIGS STREET

Vermilion Road is being repaved from Brownhelm Station to the county line which is anticipated to be completed in CY 2020. The MPO has committed \$673,094 in STP funds. The northern portion of the road was completed earlier in SFY 2019.

In SFY 2022 <u>Sunnyside Road</u> will be repaved from the railroad tracks to Jerusalem Road. **\$825,606** has been awarded by the MPO.

<u>Meigs Street</u> is set to be reconstructed and a multiuse path created in SFY 2021. The MPO awarded \$186,556 in STP funds for engineering in anticipation of the project with another \$849,615 dedicated towards construction.



These two projects will be done jointly in early 2020 to minimize construction. The <u>US 6/Berlin Road</u> project involves intersection improvements including realignment. MPO Requested Funds: \$350,000 STP

The <u>US 6 Bridge</u> project involves painting of the bridge's parapet and handrail. MPO Requested Funds: \$90,000 TA





Vermilion Road

Meigs Street

Real Property in the

COLUMBUS AVENUE/ STRUB ROAD INTERSECTION PROJECT AND MONROE STREET

This project was split into two since the project has experienced significant delays due to Utility R/W issues associated with ODOT part of project.

The <u>Columbus Avenue</u> portion of this project is completed.

The <u>Strub Road</u> (US 250 to Perkins Avenue) portion of the project is scheduled to be done by the end of CY 2020.

<u>Monroe Street</u> will be resurfaced and intersections improved from Decatur Street to Meigs Street. MPO Request: \$759,427 STP funds





OTHER

<u>Project Scoring Sheets</u>: The MPO staff has been actively working the with project selection committee on updating the scoring sheets. The Surface Transportation Program sheets are finished while the Transportation Alternative program sheets will be worked on later this year.

Long Range Transportation Plan (LRTP) 2045: Staff is currently undergoing public involvement efforts for the LRTP. The LRTP covers all projects in the MPO planning area that are eligible to receive federal funding for the next twenty five years. Staff is currently working on setting up interviews with stakeholders. A kick off meeting is scheduled for 2/12 at 4:00 PM at the 243 Columbus Avenue.





QUESTIONS?

Other Business?

The next meeting is scheduled for March 10 $^{\rm th}$, 2020





Erie Regional Planning Commission MPO BPAC Meeting Minutes December 11th, 2018

PRESENT: Ann Daniel, John Daniel, Citizens; Greg Voltz, Tom Horsman, and Nicole DeFreitas, City of Sandusky; Gary Boyle, Perkins Township; Crystal Buntz, Alliance Abroad, Steve Poggiali, Nicole Grohe; ERPC staff.

Ms. Grohe called the meeting to order at 2:00 P.M. in the ERPC Third Floor Conference Room of the Erie County Services Complex, 2900 Columbus Avenue. She then proceeded with a Power Point presentation.

<u>Agenda Item #1 Approval of September 11th, 2018 Meeting Minutes</u>: Ms. Grohe presented the minutes from the September 11th, 2018 meeting. Ms. Daniel mentioned a typo. Ms. Grohe stated that she would correct it. Ms. Buntz motioned to approve the minutes with the corrected typo and Ms. DeFreitas seconded the motion; all voted aye, motion passed. No further discussion was held on this item.

<u>Agenda Item #2 Current and Future MPO Projects:</u> Ms. Grohe reviewed the current projects that the MPO is involved with and discussed those set to occur. No further discussion was held on this item.

<u>Agenda Item #3 MPO Project Solicitation:</u> Ms. Grohe stated that the MPO was currently soliciting for projects for SFY 2023. She stated that the project selection committee had previously met on these projects and ranked them, but the Policy Committee had requested another review and recommendation. She stated that once the project selection committee had reconvened and made their recommendations she would forward the projects to the committee for comments. No further discussion was held on this item.

Agenda Item #4 Bicycle and Pedestrian Plan Update: Ms. Grohe then presented material covering the process for undertaking the Bicycle and Pedestrian Plan Update. She stated that earlier in the year the committee approved also serving as the Bicycle and Pedestrian Plan Update steering committee and as a result that is why the committee is involved in this process. She discussed the role of the steering committee and reviewed the introduction chapter of the plan. There were no comments. The committee discussed meeting again at the end of January.

<u>Agenda Item #5 Updates</u>: Ms. DeFreitas shared with the committee that the Sandusky Transit System will be expanding its blue line and has begun to enter into contracts with local organizations in hopes of increasing revenue. Ms. Buntz also shared some bicycling and walking marketing materials she received at a seminar out of state.

No other discussion was held. The meeting was adjourned.

Respectively Submitted,

ee (or olg

Nicole Grohe, Associate Planner Erie County Offices of Regional Planning Metropolitan Planning Organization

1

Erie Regional Planning Commission MPO BPAC Meeting Minutes March 12th, 2019

PRESENT: Brian Rospert, Village of Milan; Amy Palsa, Erie County Human Resources; Ann Daniel and Dan Baum Citizens; Gary Boyle, Perkins Township; Nicole DeFreitas, Sandusky Transit System; Tom Horsman, City of Sandusky; Crystal Buntz and Linda Todi, Alliance Abroad; Steve Poggiali and Nicole Grohe; ERPC staff.

Ms. Grohe called the meeting to order at 2:00 P.M. in the ERPC Third Floor Conference Room of the Erie County Services Complex, 2900 Columbus Avenue. She then proceeded with a Power Point presentation.

<u>Agenda Item #1 Approval of January 29th, 2019 Meeting Minutes</u>: Ms. Grohe presented the minutes from the January 29th, 2019 meeting. Ms. Palsa motioned to approve the minutes and Ms. Buntz seconded the motion; all voted aye, motion passed. No further discussion was held on this item.

<u>Agenda Item #2 Review of Current MPO Projects</u>: Ms. Grohe went over projects that the MPO is sponsoring in SFY 2019 and 2020. She also discussed the newly awarded MPO sponsored projects for SFY 2023. No further discussion was held on this item.

Agenda Item #3 Review of Existing Bicycle and Pedestrian Programs: Ms. Grohe then discussed some of the changes she made in the existing routes chapter, or Section Two, since the last committee meeting. She inquired if there were any questions or comments. Mr. Boyle added that he noticed some errors in the presentation regarding route starting and termination points. Ms. Grohe stated that she would correct these. Under the Perkins School Campus existing facility route Briar not Meadowlawn School should be listed. He also mentioned that sidewalks on Marshall Avenue will extend to Columbus Avenue. Ms. Grohe added that she noticed that within the City of Huron's existing routes Cleveland Road should be classified as east and west. No further discussion was held on this item.

Agenda Item #4 Review of Upcoming or Currently Underway Bicycle and Pedestrian Infrastructure, Programs and Plans: Ms. Grohe then presented to the committee the programs, plans and projects that will be occurring in the area, or Section Three. She inquired if there were any questions or comments. Mr. Poggiali suggested adding a project that will be occurring on SR 113 in the Village of Milan. Mr. Boyle also suggested adding a project that will be occurring on Marshall Avenue. Ms. Grohe stated that she would add these projects to the plan. No further discussion was held on this item.

Agenda Item #5 Public Outreach Discussion: Ms. Grohe then presented some public outreach methods that she planned on utilizing during the update process. Ms. Grohe stated that she would create a survey to distribute to the general public to gauge where bicycle and pedestrian infrastructure should be created. She added that she would make this survey available online and in hard copy format. She encouraged committee members to contact her if they could contribute with posting the survey either electronically or in hard copy format. Ms. Buntz stated that she would be willing to present the survey to students at the next safety orientation in the spring. Mr. Baum

suggested that staff contact the local school transportation departments and newspaper companies with paper distributing routes as they may have some useful insights to offer on the topic. She stated that she would look into these suggestions. No further discussion was held on this item.

Agenda Item #5 Updates:

<u>Alliance Abroad Safety Presentations</u>: Ms. Grohe stated that she is working with Alliance Abroad on presenting bicycle and pedestrian safety information for their students for this year.

<u>Active Transportation Month 2019</u>: Ms. Grohe stated that she will send the committee more information about Active Transportation Month events once planning is completed. She reminded the committee that the MPO staff hosts the program every May in recognition of national Bike Month.

Respectively Submitted,

Nicole Grohe, Associate Planner Erie County Offices of Regional Planning Metropolitan Planning Organization

Erie Regional Planning Commission MPO BPAC Meeting Minutes June 11th, 2019

PRESENT: Tom Horsman and Wes Poole, City of Sandusky; Steve Poggiali and Nicole Grohe; ERPC staff.

Ms. Grohe called the meeting to order at 2:00 P.M. in the ERPC Third Floor Conference Room of the Erie County Services Complex, 2900 Columbus Avenue. She then proceeded with a Power Point presentation.

Agenda Item #1 Approval of March 12th, 2019 Meeting Minutes: Ms. Grohe presented the minutes from the March 12th, 2019 meeting. Mr. Horsman motioned to approve the minutes and Mr. Poole seconded the motion; all voted aye, motion passed. No further discussion was held on this item.

Bicycle and Pedestrian Plan Update

Agenda Item #2 Survey Results: Ms. Grohe then discussed the results from the Bicycle and Pedestrian Plan Update. Committee members discussed involving the local schools through the Safe Routes to School Program in the fall, adding questions asking the survey taker's sex, residency, and specific destination in future surveys. Mr. Poole requested that the data from the charts be displayed side by side to compare results. Ms. Grohe stated that she would arrange a document in that format and send it out. No further discussion was held on this item.

Agenda Item #3 Review of the Bicycle and Pedestrian Plan Goals: Ms. Grohe then presented a draft of the goals portion of the plan, or Section Five. She inquired if there were any questions or comments. There were none from those present. Mr. Poggiali suggested that the goals be e-mailed out for comments to ensure that those who were not present had a chance to review. Ms. Grohe stated that she would send the goals out for comment. No further discussion was held on this item.

Agenda Item #4 Infrastructure Recommendations Scoring Discussion and Public Outreach Meeting Schedule: Ms. Grohe then discussed that in order to construct the recommended infrastructure section of the plan she would need the steering committee to suggest a scoring method for projects. She added that a scoring method is needed to ensure that performance measures can be structured and that the plan was consist with the Long Range Transportation planning process. She reviewed the format that was used in the 2013 plan update. She stated that she would send out a draft template to the committee and inquire about their thoughts. She added that once this section was drafted there will be a public meeting scheduled to discuss the plan to date. She stated that she anticipated that this meeting would occur in late summer. No further discussion was held on this item.

Bicycle and Pedestrian Advisory Committee Materials

<u>Agenda Item #5 Review of Current MPO Projects</u>: Ms. Grohe went over projects that the MPO is sponsoring in SFY 2019 through 2023 and where they are in the construction process. No further discussion was held on this item.

Agenda Item #6 Updates:

<u>Alliance Abroad Safety Presentations</u>: Ms. Grohe stated that she is still working with Alliance Abroad on presenting bicycle and pedestrian safety information for their students for this year.

<u>Active Transportation Month 2019</u>: Ms. Grohe reviewed the activities that were done for Active Transportation Month. She presented coloring contest entries to the committee and asked for their assistance on voting. She also e-mailed out entries to those who were not present. No further discussion was held on this item.

Other Discussion: In addition, Mr. Poole mentioned that a grass roots group called BayCycles may be a good candidate for representation on the steering committee. He added that events that are scheduled for the organization could be also displayed on the county's active transportation website once it is better established. Ms. Grohe stated that she would reach out to this group and ask if they would be interested in joining.

Respectively Submitted,

Nicole Grohe, Associate Planner Erie County Offices of Regional Planning Metropolitan Planning Organization

Erie Regional Planning Commission MPO BPAC Meeting Minutes September 10th, 2019

PRESENT: Devin Pollick, Erie County Health Department; Doug Green, City of Huron; Melanie Murray and Nick Bloustay, Perkins Township; Ann and John Daniel, Citizens; Steve Poggiali and Nicole Grohe; ERPC staff.

Ms. Grohe called the meeting to order at 2:00 P.M. in the ERPC Third Floor Conference Room of the Erie County Services Complex, 2900 Columbus Avenue. She then proceeded with a Power Point presentation.

<u>Agenda Item #1 Approval of June 11th, 2019 Meeting Minutes</u>: Ms. Grohe presented the minutes from the June 11th, 2019 meeting. Mr. Green motioned to approve the minutes and Ms. Murray seconded the motion; all voted aye, motion passed. No further discussion was held on this item.

Bicycle and Pedestrian Plan Update

<u>Agenda Item #2 Proposed Infrastructure and Routes</u>: Ms. Grohe then presented the recommended infrastructure routes. She discussed how they were created and asked the committee for their comments. Mr. Green suggested that the plan include all of the originally proposed routes. Mr. Poggiali reminded the group that if they have any suggestions or changes they are welcomed. Comments that Mr. Voltz made were shared and discussed with the committee in his absence. No other comments were made.

<u>Agenda Item #3 Next Steps</u>: Ms. Grohe then reviewed the next steps in the planning process which included discussing the remaining parts of the plan. She stated that she would like to hold a public meeting soon to present portions of the plan that are completed and to garner some public input. She added that she would send out the materials to the committee prior to the public meeting as well as a meeting invitation. No further discussion was held on this item.

Bicycle and Pedestrian Advisory Committee Materials

<u>Agenda Item #4 Review of Current MPO Projects</u>: Ms. Grohe went over projects that are occurring, or are soon to be started that are associated with the MPO. No further discussion was held on this item.

Respectively Submitted,

Nicole Grohe, Associate Planner Erie County Offices of Regional Planning Metropolitan Planning Organization

Erie Regional Planning Commission MPO BPAC Meeting Minutes January 7th, 2020

PRESENT: Doug Green, City of Huron; Wes Poole, City of Sandusky; Ann and John Daniel, and Rich DeLombardo, Citizens; Steve Poggiali and Nicole Grohe; ERPC staff.

Ms. Grohe called the meeting to order at 2:00 P.M. in the ERPC Third Floor Conference Room of the Erie County Services Complex, 2900 Columbus Avenue. She then proceeded with a Power Point presentation.

<u>Agenda Item #1 Approval of September 10th, 2019 Meeting Minutes</u>: Ms. Grohe presented the minutes from the September 10th, 2019 meeting. Mr. Green motioned to approve the minutes and Mr. Poole seconded the motion; all voted aye, motion passed. No further discussion was held on this item.

Bicycle and Pedestrian Plan Update

<u>Agenda Item #2 Review of Public Comments</u>: Ms. Grohe then presented the recommendations that were made during the public comment period (12/2-12/30). She shared the following comments that had come from the Citizen Advisory/Safety Committee:

-In regards to Rye Beach Road in Huron-sidewalks need to be added from Bogart Road over the overpass. With the industrial park, campus and Mucci Farms development at Bogart and Rye Beach Roads there has been an influx of pedestrians in the area.

-In regards to Pipe Street in Sandusky, there needs to be sidewalks added to the street and it needs to be converted to a one-way. Drivers use the street as a cut through and speed.

She stated that the recommendations have been added to the plan.

Agenda Item #3 Plan Recommendation: Ms. Grohe then recommended that the committee make a motion to recommend the Bicycle and Pedestrian Plan Update to the Technical Advisory and Policy Committee for formal approval. Mr. Voltz made a motion to recommend the 2020 Bicycle and Pedestrian Plan Update to the MPO Technical Advisory and Policy Committees, and Mr. Green seconded the motion; all voted aye, motion passed. Ms. Grohe stated that at the next committee meeting she would present a resolution for the committee to formally adopt the plan. No further discussion was held on this item.

Agenda Item #4 Updates Bicycle and Pedestrian Advisory Committee Materials

Road Safety Plan Draft: Ms. Grohe then reviewed some highlights from the draft Road Safety Plan which was done by WSP/Murphy Epson. She stated that the plan is available for review online and that public comments were being accepted through 1/13. Some of the committee members questioned the plan methodology. Ms. Grohe encouraged them to review the plan and send their inquiries and comments to the consultants/planning staff. Mr. DeLombardo suggested that EHOVE be contacted to help remediate the traffic accidents that were listed as occurring at the intersection of Mason Road and US 250 as it was listed as an intersection of concern in the plan. No further discussion was held on this item.

US 6 Corridor Study: Ms. Grohe then reviewed highlights from the US 6 Corridor Study which was completed by TranSystems. She reviewed the consultant's recommendations. Mr. Poole inquired what the next steps were planned for this project. Mr. Poggiali stated that a project committee would be meeting to discuss which recommendations to submit to ODOT for funding. Mr. Poole stated that he would like to attend the meeting as a supporter of bicycle and pedestrian infrastructure. Mr. Poggiali stated that he would be added to the distribution list for the meeting, but would not have a vote. No further discussion was held on this item.

<u>Review of Current MPO Projects</u>: Ms. Grohe went over projects that are/were occurring associated with the MPO. No further discussion was held on this item.

Project Scoring Sheets: Ms. Grohe stated that the MPO project selection committee has finished working on the restructuring of the Surface Transportation Program scoring sheets. She stated that the sheets will be utilized during the next solicitation cycle and added that revisions to address any unforeseen issues with the sheets may be made as needed. No further discussion was held on this item.

2045 Long Range Transportation Plan Update (LRTP): Ms. Grohe explained what the Long Range Transportation Plan was and informed the committee that the MPO would be undergoing an update to their plan this year. She stated that staff will be conducting stakeholder interviews to compile preliminary data and that a kick off meeting is scheduled 2/12 at the office building downtown. No further discussion was held on this item.

Respectively Submitted,

Nicole Grohe, Associate Planner Erie County Offices of Regional Planning Metropolitan Planning Organization

Erie Regional Planning Commission

MPO Combined Technical Advisory and Policy Committees

Meeting Minutes January 23, 2020

PRESENT: Pat Shenigo, Erie County Commissioner; Matt Rogers, Erie County Engineers Office; Bob England, Erie County Health Department; Doug Green, City of Huron; Tony Valerius, City of Vermilion; Melanie Murray, Gary Boyle, Perkins Township; Nicole DeFreitas, Aaron Klein, Josh Snyder, Tom Horsman, Greg Voltz, City of Sandusky; Mike Schafrath, ODOT District 3; Dave Foster, ERPC Chair; Mike Parker, Oxford Township Trustee; Nick Katsaros, First Energy; Greg Hill, Sawmill Creek Resort; Dan Frederick, Milan Township Trustee; Carrie Whitaker, Nicole Grohe; ERPC staff.

Ms. Poggiali called the meeting to order at 2:00 P.M. at the Erie County Office Building 3rd floor chambers, 247 Columbus Avenue, Sandusky, Ohio.

<u>Special Presentation</u>: Mr. Poggiali introduced a special guest speaker, Mr. Ferzan Ahmed, Executive Director of the Ohio Turnpike and Infrastructure Commission. Mr. Ahmed presented on the status of the Ohio Turnpike: past, present, and future. Upon conclusion of the presentation Mr. Poggiali thanked Mr. Ahmed and moved into the business portion of the meeting.

Agenda Item #1 Consideration of the December 19, 2019 Combined Technical Advisory and Policy Committee Meeting Minutes: Ms. Poggiali requested that the committee consider the approval of the minutes from the combined TAC and Policy Committee meeting from December 19, 2019. Mr. Horsman motioned to approve the minutes as presented and Mr. Foster seconded the motion. All voted aye and the motion was passed with no further discussion on the item.

<u>Agenda Item #2: Election of 2020 Officers:</u> Mr. Shenigo and Mr. Boyle agreed to serve as Chair and Vice-Chair (respectively) of the 2020 MPO Policy Committee. Mr. Foster motioned to elect Mr. Shenigo as Chair and Mr. Boyle as Vice-Chair. Mr. Green seconded the motion and all voted aye; the motion was passed with no further discussion on the item.

Agenda Item #3: Resolution 2020-01 Approval of the Erie County Bicycle and Pedestrian Plan Update: Mr. Poggiali discussed that staff has completed the 5 year update of the MPO's Bicycle and Pedestrian Plan. He stated that Ms. Grohe had presented the plan at the December 19th Combined MPO meeting and noted the comment period for the plan had ended on December 30th. No additional comments were received; he requested a motion to approve Resolution 2020-01 approving the Erie County Bicycle and Pedestrian Plan Update. Mr. Boyle made a motion to approve Resolution 2020-01, Ms. DeFreitas seconded; all voted aye and the motion was passed. No further discussion was held on the item.

Agenda Item #4: Resolution 2020-02 TIP Amendment for PID 110361 Vermilion Sunnyside Road Resurfacing Project: Ms. Whitaker stated the City of Vermilion had submitted a request to move funding for PID 110361 LOR-CR624-0.99 (Sunnyside Road) resurfacing project from State Fiscal Year (SFY) 2022 to 2021. Ms. Whitaker noted the board had previously approved \$825,606 in Surface Transportation Funds (STP) for SFY 2022; she stated the MPO budget can accommodate the request and the Ohio Department of Transportation District Three had no issues with moving up the project. Mr. Green motioned to approve Resolution 2020-02 amending the SFY 2018-2022 TIP to move \$825,606 in STP funding for PID 110361 from SFY 2022 to 2021; Mr. Voltz seconded the motion and all voted aye. The motion was passed and no further discussion was held on this item.

Agenda Item #5: Updates:

Long Range Transportation Plan Update: Ms. Whitaker stated ERPC staff was in the process of updating its 2040 Long Range Transportation Plan (LRTP). She noted stakeholder surveys had been circulated and requested everyone complete a survey. She noted the survey is available online and a hard copy was available at today's meeting. Additionally she noted staff would follow up with stakeholders either by phone or in person. She explained the plan update was due in July 2020 and the first public meeting would be held on February 12th at 4pm in the 3rd floor chambers at the Erie County Office Building at 247 Columbus Avenue, Sandusky. No further discussion was held on this update.

<u>Safe Routes to Schools Program</u>: Ms. Whitaker stated that ODOT has published this year's application and instructions on their Safe Routes to School webpage. Applications are due to ODOT by March 6th and stated the application requires a letter of support from the MPO; she requested those applying to contact her to coordinate. Mr. Snyder inquired if ODOT task order consultants were being used for the program. Ms. Whitaker indicated that to her knowledge task order consultants were only used for development of school travel plans. No further discussion was held on this update.

SFY 2021-2014 TIP Update: Ms. Whitaker stated that ERPC is in the process of updating the SFY 2021-2024 TIP. She explained the TIP is the 4 year Transportation Improvement Program and the document lists all transportation projects in the region that have a source of federal funding. She stated the first draft is due to ODOT on February 7th and once comments from ODOT and FHWA have been received and incorporated, the draft would be made available for public comment. She noted a public open house has been scheduled for March 30th and the final draft is due to ODOT on May 1st. No other discussion was held on this update.

Mr. Poggiali noted the next MPO Combined TAC/Policy Meeting is scheduled for February 27, 2020 in the 2nd floor conference room at 2900 Columbus Avenue, Sandusky. No further discussion was held and the meeting was adjourned.

Respectively Submitted,


Carrie Whitaker, Sr. Transportation Planning Engineer Erie County Office of Regional Planning Metropolitan Planning Organization

Appendix C

Cost Estimates

Element Name	Cost								
Sidewalk		median		avg		min		max	unit
Sidewalk (concrete) 2019	\$	29.74	\$	35.24	\$	2.30	\$	451.54	linear ft
	-								
Pedestrian Signal		median		avg		min		max	unit
Pedestrian Signal	\$	1,079.28	\$	12,643.05	\$	143.17	\$	11,013.11	
2019									each
Multi-Use Trail Paved		modian		21/7		min		may	unit
Multi-Use		median		avg		min		max	unit
Trail Paved	Ś	287,442.05	Ś	529,884.55	Ś	71,265.81	Ś	4,722,992.29	
2019	Ŧ	20777 12:00	Ŧ	010,000.000	Ŧ	, 1,200101	Ŧ	.,, ==,00 =0	mile
Signed									
Bicycle Route		median		avg		min		max	unit
Signed									
Signed Bicycle Route	Ś	29,999.70	\$	27,609.86	\$	5,903.02	\$	70,847.31	
2019	Ş	29,999.70	Ş	27,009.80	Ş	5,905.02	Ş	70,847.51	mile
2015									mile
Stripped Crosswalk		median		avg		min		max	unit
2013	\$	340.00	\$	770.00	\$	110.00	\$	2,090.00	each
Streetlight		median		avg		min		max	
	~	2 0 6 4 7 2	÷	5 274 40	~	244.44	~	45 200 22	
<pre>//www.usa-traffic-signs.com/Road_s/2 2019</pre>	Ş	3,964.72	\$	5,374.40	\$	341.41	\$	15,308.22	
2019									
https://www.usa-traffic-signs.com/Road		s/29.htm							
bicycle sign 30x30 \$65									
facilities and every 2 to 3 blocks along									
bicycle facilities, unless another type									
of sign is used (e.g., within 150 ft of a									

Element Name				Cos	st			
Multi-Use								
Unpaved Trail	median		avg		min		max	unit
Multi-Use	602.266.02	~	122 600 00	÷	22 540 60	~	454 522 00	
Unpaved Trail 2019	\$92,366.92	Ş	133,688.09	Ş	32,510.69	Ş	454,532.89	mile
2019			<u></u>					
Flashing beacon	median		avg		min		max	unit
Flashing beacon	\$ 5,693.78	\$	11,024.12	\$	396.47	\$	65,087.45	
2019								each
High Visibility								
Cross Walk High Visibility	median		avg		min		max	unit
Cross Walk	\$ 3,381.02	Ś	2.797.33	\$	660.79	Ś	6.288.48	
2019	\$ 5,501.02	Ļ	2,757.55	Ţ	000.75	Ļ	0,200.40	each
								2
Shared lane								
/bicycle marking	median		avg		min		max	unit
Chanadiana								
Shared lane	\$176.21	\$	198.24	\$	24.23	\$	660.79	
/bicycle marking 2019	\$176.21	Ş	198.24	Ş	24.23	Ş	660.79	each
2015								cucii
Multi-Use	median		avg		min		max	unit
Multi-Use								unit
Multi-Use Unpaved Trail	median \$923,670.25	\$	avg 133,688.09	\$	min 32,510.69	\$	max 454,532.89	
Multi-Use		\$		\$		\$		unit mile
Multi-Use Unpaved Trail		\$		\$		\$		
Multi-Use Unpaved Trail		\$		\$		\$		
Multi-Use Unpaved Trail 2019	\$923,670.25	\$	133,688.09	\$	32,510.69	\$	454,532.89	mile
Multi-Use Unpaved Trail 2019 Pedestrian Signal Pedestrian Signal	\$923,670.25		133,688.09	\$	32,510.69	\$ 	454,532.89	mile
Multi-Use Unpaved Trail 2019 Pedestrian Signal	\$923,670.25 median		133,688.09 avg		32,510.69 min		454,532.89 max	mile
Multi-Use Unpaved Trail 2019 Pedestrian Signal Pedestrian Signal 2019	\$923,670.25 median		133,688.09 avg		32,510.69 min		454,532.89 max	mile unit
Multi-Use Unpaved Trail 2019 Pedestrian Signal Pedestrian Signal 2019 Pedesestrian	\$923,670.25 median \$ 1,079.28		133,688.09 avg 12,643.05		32,510.69 min 143.17		454,532.89 max 11,013.11	mile unit
Multi-Use Unpaved Trail 2019 Pedestrian Signal Pedestrian Signal 2019	\$923,670.25 median		133,688.09 avg		32,510.69 min		454,532.89 max	mile unit
Multi-Use Unpaved Trail 2019 Pedestrian Signal Pedestrian Signal 2019 Pedesestrian Crossing Pedesestrian	\$923,670.25 median \$ 1,079.28	\$	133,688.09 avg 12,643.05		32,510.69 min 143.17 min		454,532.89 max 11,013.11	mile unit
Multi-Use Unpaved Trail 2019 Pedestrian Signal Pedestrian Signal 2019 Pedesestrian Crossing	\$923,670.25 median \$ 1,079.28 median	\$	133,688.09 avg 12,643.05 avg	\$	32,510.69 min 143.17 min	\$	454,532.89 max 11,013.11 max	mile unit
Multi-Use Unpaved Trail 2019 Pedestrian Signal Pedestrian Signal 2019 Pedesestrian Crossing Pedesestrian Crossing	\$923,670.25 median \$ 1,079.28 median	\$	133,688.09 avg 12,643.05 avg	\$	32,510.69 min 143.17 min	\$	454,532.89 max 11,013.11 max	mile unit
Multi-Use Unpaved Trail 2019 Pedestrian Signal Pedestrian Signal 2019 Pedesestrian Crossing Pedesestrian Crossing	\$923,670.25 median \$ 1,079.28 median	\$	133,688.09 avg 12,643.05 avg	\$	32,510.69 min 143.17 min	\$	454,532.89 max 11,013.11 max	mile unit
Multi-Use Unpaved Trail 2019 Pedestrian Signal Pedestrian Signal 2019 Pedesestrian Crossing Pedesestrian Crossing	\$923,670.25 median \$ 1,079.28 median	\$	133,688.09 avg 12,643.05 avg	\$	32,510.69 min 143.17 min	\$	454,532.89 max 11,013.11 max	mile unit
Multi-Use Unpaved Trail 2019 Pedestrian Signal 2019 Pedesestrian Crossing Pedesestrian Crossing 2019	\$923,670.25 median \$ 1,079.28 median	\$	133,688.09 avg 12,643.05 avg 360.00	\$	32,510.69 min 143.17 min	\$	454,532.89 max 11,013.11 max	mile unit
Multi-Use Unpaved Trail 2019 Pedestrian Signal Pedestrian Signal 2019 Pedesestrian Crossing Pedesestrian Crossing	\$923,670.25 median \$ 1,079.28 median \$ 341.41	\$	133,688.09 avg 12,643.05 avg	\$	32,510.69 min 143.17 min 264.31	\$	454,532.89 max 11,013.11 max 1,365.63	mile unit each





Liquid Thermoplastic Uses:

- Highways
- Roads
- Streets
- Intersections
- Arrows and Legends
- Cross Walks
- and More!

LIQUID THERMOPLASTIC

HIGH PERFORMANCE TRAFFIC MARKING PAINT

THE ULTIMATE IN PERFORMANCE AND DURABILITY

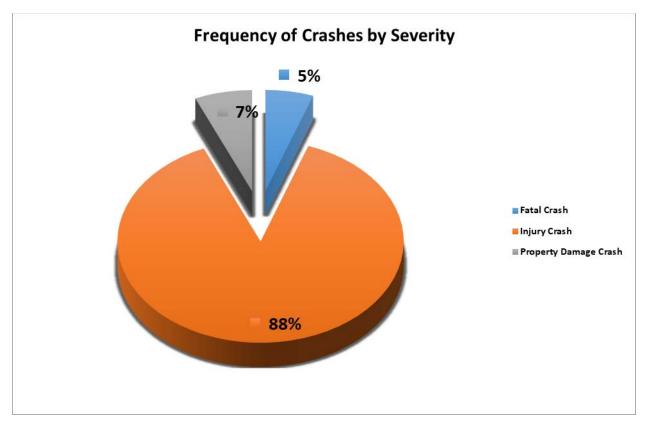
Advantages:

- Cold-spray-applied Liquid Thermoplastic featuring hot-applied thermoplastic performance
- Meets fed spec TTP-1952d and TTP-1952e
- Liquid Thermoplastic Traffic Marking Paint can be applied with standard airless spray equipment

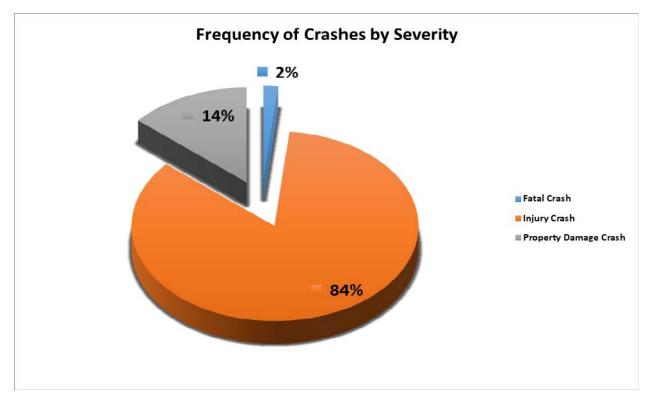
PRODUCT #	DESCRIPTION	WEIGHT	PRICE
M1297P	White 5 - Gallon Pail	72 lbs.	\$ 130.99
M1297D	White 55 - Gallon Drum	800 lbs.	\$ 1,390.99
M1296P	Yellow 5 - Gallon Pail	72 lbs.	\$ 130.99
M1296D	Yellow 55 - Gallon Drum	800 lbs.	\$ 1,390.99
M1298P	Blue 5 - Gallon Pail	72 lbs.	\$ 132.99
M1298D	Blue 55 - Gallon Drum	800 lbs.	\$ 1,395.99
M1299P	Red 5 - Gallon Pail	72 lbs.	\$ 174.99
M1299D	Red 55 - Gallon Drum	800 lbs.	\$ 1,773.99
M1294P	Black 5 - Gallon Pail	72 lbs.	\$ 126.99
M1294D	Black 55 - Gallon Drum	800 lbs.	\$ 1,328.99

Infrastructure Reccomendations							
Route Name	Steering Committee Reccomendation-5 per instance (max. 15)	User Survey Reccomendation-1 per instance (max. 5)	Public Meeting - 1 per instance (max. 5)	Linked Specifically to Another Plan/Project-10	Documented High Accident Location-15	Total	Rank
Division	5	0	0	0	0	5/50	
Southern	5	1	1	10	0	17/50	7
Perkins	15	1	1	10	15	42/50	3
Southern II	0	1	1	0	0	2/50	
Sailorway	0	0	0	10	15	25/50	6
Eastern	10	2	1	10	15	38/50	4
South Central	0	0	0	0	0	0/50	
South Central II	0	1	0	0	0	1/50	
Bogart	10	1	1	0	15	27/50	5
Western Central	5	1	0	0	0	6/50	
Eastern Bay	15	3	1	10	15	44/50	2
Western Bay	15	5	0	10	15	45/50	1
Central Upper	15	5	0	10	15	45/50	1
Eastern Upper	10	1	0	0	0	11/50	8
US 250	15	5		10	15	45/50	1
Sandusky Central	15	2		10	15	42/50	1
Mason West	0	0	1	0	0	1/50	
Mason East	0	0	1	0	0	1/50	

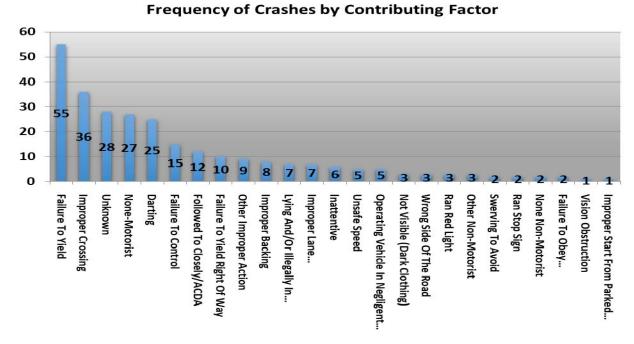
Safety Study



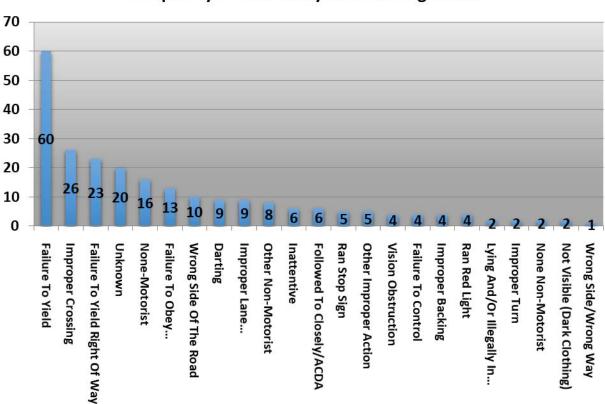
Pedestrian



Bicycle

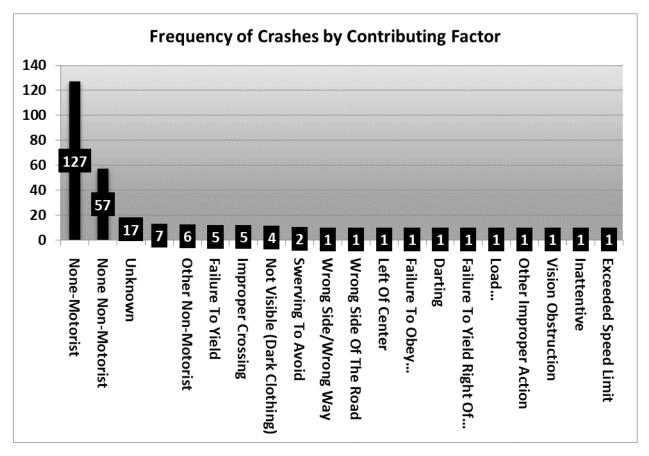


Walking

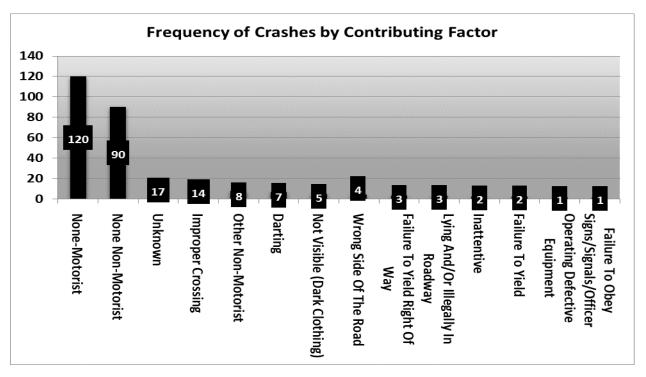


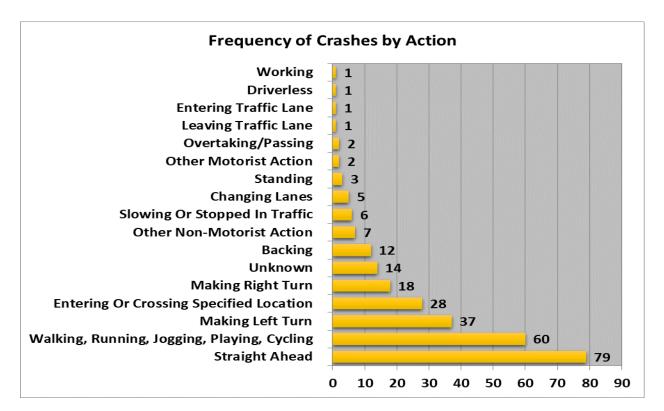
Frequency of Crashes by Contributing Factor

Bicycle

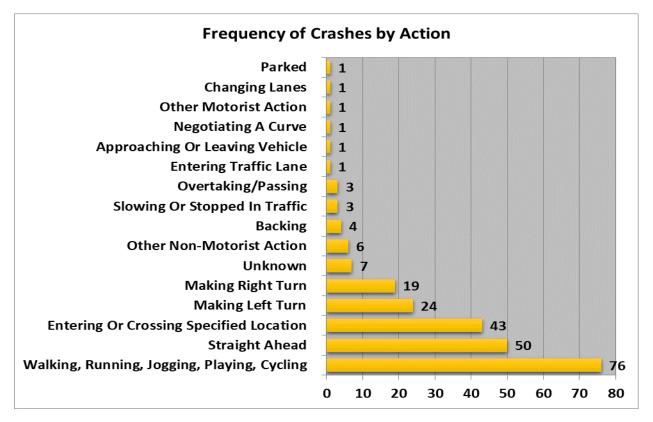


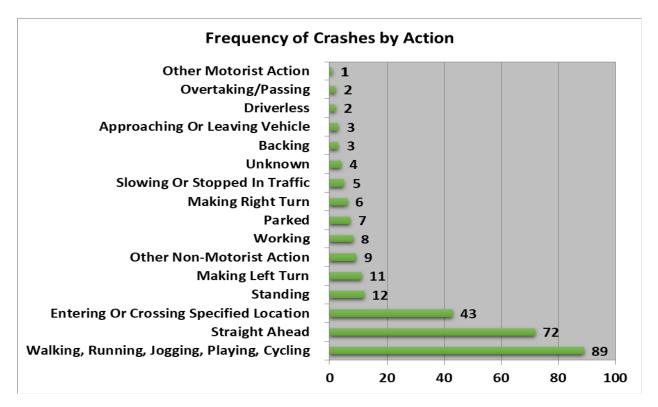




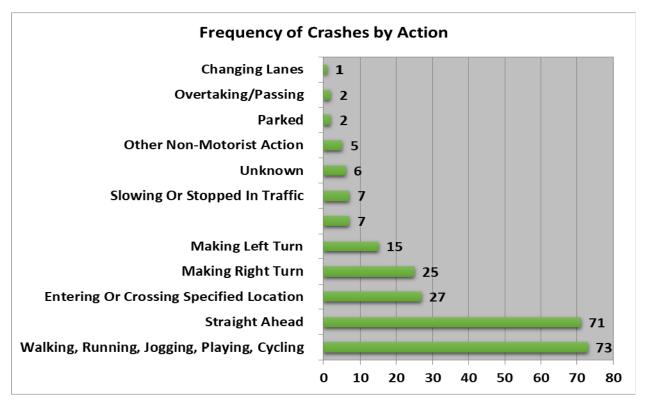


Ped



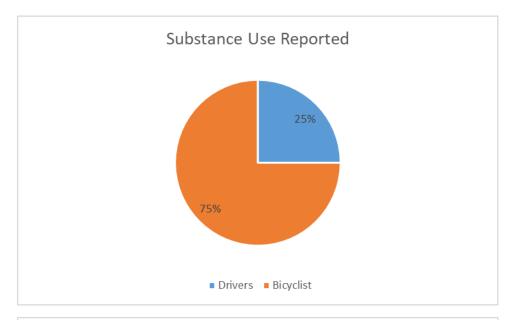


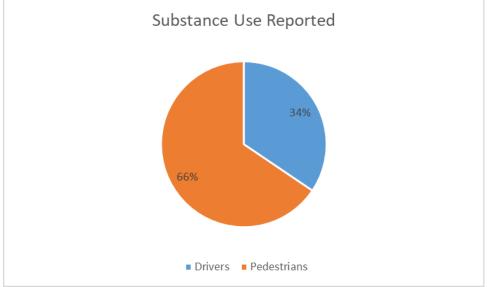
Ped



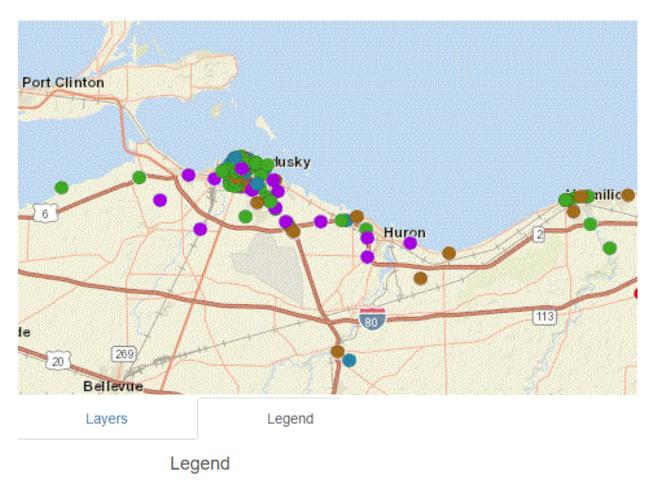
Bike

2014-2019 GCAT Data for Pedestrians and Bicyclist for the ERPC area





No pedeestrian or bicycle related fatalities



Crash Analytics

Crash Details

- PGO / No Injury Found
- Possible Injury
- Visible Injury
- Serious Injury
- Fatal Injury

